

## INTRODUCTION TO RESEARCH ACTIVITIES AND TEACHING PROGRAMS

Prepared by

Gary R.W. Denton Director

February 2012

Water & Environmental Research Institute of the Western Pacific University of Guam



WERI hydrogeologist, Dr. John Jenson (left), and karst geologist, Dr. John Mylroie (second left), of Mississippi State University, share a light hearted moment of conversation with WERI graduate student, Rob MacCracken, and host and field guide, Jesse Haulifar, during their field study of the groundwater resources of Fais Island, a low lying atoll Island in Yap State, Federated States of Micronesia.



WERI hydrology students in the Environmental Science MS Program learn how to calculate stream flow measurements in the Lonfit River, Guam





#### Water & Environmental Research Institute of the Western Pacific University of Guam



The Water & Environmental Research Institute of the Western Pacific, or WERI, is one of 54 water research institutes established by U.S. Congressional legislation at each Land Grant University in the United States and in several territories. The institute is now in its 37<sup>th</sup> year of operation.

WERI's mission is to seek solutions through research, teaching, and outreach programs, to issues and problems associated with the location, production, distribution, and freshwater management of resources. WERI provides technical expertise, and conducts vigorous research and both undergraduate and graduate teaching programs aimed at improving economic conditions and the quality of life for citizens of Guam and various regional island nations. WERI also runs a state of the technology water analytical laboratory and geographical information systems facility.

WERI administers and carries out research, training, and other information transfer programs under a variety of federal and local funding sources, but the institute was created specifically to administer Department of Interior (US Geological Survey) money under Section 104-B of the National Institute of Water Research (NIWR) 104-B Program. WERI has responsibility for 104-B monies on Guam, in the Commonwealth of the Northern Mariana Islands (CNMI), and in the Federated States of Micronesia (FSM).

In FY-2011 WERI faculty were involved as Principal Investigators and/or advisors on 16 research and training projects with a combined budget of approximately \$1,000,000. Of this, \$277,005 was awarded through the Water Resources Research, Institute Program administered by USGS,

while \$378,000 was received as a special appropriation from the Guam Legislature. The remainder came from Federal sources awarded either directly to the Institute, or indirectly through local Government Agencies.

Currently, WERI has six fulltime research faculty, one of whom serves as Director on a rotational basis; one emeritus research faculty; a water analysis laboratory manager and technician; two office staff, as well as several graduate and undergraduate research assistants. WERI faculty collectively teach six undergraduate courses in UOG's Pre-Engineering Program and more than double that number of graduate course in the Environmental Science MS Program.

Over the last ten years, WERI faculty have collectively published their works in 65 refereed journal articles, 44 technical reports, and well over 100 conference proceedings. They have also numerous professional presentations and training workshops. Following our most recent 5-year evaluation, WERI was once again congratulated by the evaluation panel for continuing to promote an exemplary program appropriately focused in a programmatically separate way on the water problems of Guam, the Commonwealth of the Northern Mariana Islands (CNMI) and the Federated States of Micronesia (FSM).

For more information on WERI's research and academic programs please see us on the web at: <a href="http://www.weriguam.org">http://www.weriguam.org</a> or contact:

Dr. Gary Denton. gdenton@uguam.uog.edu Director, WERI, University of Guam UOG Station, Mangilao, Guam 96923

Phone: 1-671-735-2690 Fax: 1-671-734-8890



#### WERI FACULTY, STAFF & STUDENTS

#### DIRECTOR



Dr. Gary Denton Prof. Environmental Toxicology



#### **FACULTY:**



Dr. John Jenson Prof. Hydrogeology



Dr. Shahram Khosrowpanah Prof. Civil Engineering



Dr. Mark Lander Assist. Prof. Meteorology



Dr. Joe Rouse Assoc. Prof. Environmental Engineering



Dr. Yuming Wen Assoc. Prof. GIS

#### **STAFF:**



Gwendolyn Manglona Administrative Assistant



Norma Blas Secretary



Jennifer Cruz Lab Manager



Cris Tagudin Lab Technician



Nathan Habana Staff Hydrologist

#### **Research Assistants:**



Sydonia Manibusan Graduate RA



Vivianna Bendixson Graduate RA



Christine Simard Graduate RA



Walter Kelly Graduate RA



Kennedy Tolenoa Graduate RA



Von Apuya Undergraduate RA



### **ACTIVE PROJECTS** (Initiated March 1, 2012)

#### US GEOLOGICAL SURVEY WATER INSTITUTE PROGRAM





#### **GUAM:**

Teaching Teachers about Guam's Water Resources and 'Guam Water Kids': 1 Credit Hour Continuing Education Course with Guam Department of Education, Professional & International Program-University of Guam, and WERI.

One-Day Executive/Professional Field Course, with Webpage on Sustainable Management of the Northern Guam Lens Aquifer

Spatial and Temporal Analyses of the Relationship between Groundwater Salinity and Rainfall Amounts, Timing, and Intensity in the Northern Guam Lens Aquifer.

LiDAR-based Delineation and Hydrologic Modeling of Southern and Central Guam Watersheds.

#### **CNMI:**

Presenting 'CNMI Water Kids': Private Elementary/Middle Schools and Northern Marianas College of Education Outreach/Teacher Relations Program. Development of Water Usage Pattern (Diurnal Demand Pattern) for Saipan Water Distribution System.

Environmental Impact of FUDS and Brownfields Sites in Watersheds on the Eastern Side of Saipan: Phase 2. Impact on Aquatic Resources.

#### FSM:

Inventory and Assessment of Existing Sewage Treatment Facilities and Excess Sludge Handling Practices in the Federated States of Micronesia.

Improving the Weno, Chuuk Water Distribution System Using Hydraulic Modeling and Geographic Information Systems.

Atoll Island Sustainability: Information Transfer and Training for the Federated States of Micronesia (FSM).

Water System Leak Detection Training for Pohnpei Utilities Corporation (PUC), the Federated States of Micronesia.

#### OTHER FUNDED PROJECTS

#### NATIONAL WEATHER SERVICE

Pacific ENSO Applications Center.

### GUAM BUREAU OF STATISTICS AND PLANS (NOAA)

- a. Degradation/Restoration Assessment of the Piti-Asan Watershed
- b. Development of a Digital Watershed Atlas for Northern Guam

#### **GUAM EPA (USEPA)**

GWUDI Study: Precision Mapping of Isohyets in Target Storms over the Northern Guam Lens Aquifer (ongoing).

#### **USGS**

Hydrological Database for Northern Guam (ongoing)

#### **DIRECT LOCAL FUNDING**

- 1. GUAM HYDROLOGIC SURVEY Spatio-temporal Analysis of Groundwater Quality in Guam (ongoing).
- 2. WATER RESOURCES MONITORING PROGRAM Stream-flow, Sediment Discharge, Rainfall and Groundwater Characteristics Data Collections in Guam (ongoing).



#### Teaching Teachers about 'Guam's Water Kids': 1-Credit Hour Continuing Education Course with Guam DoE, PIP at UOG, & WERI

### Funded by: US Geological Survey, Water Institute Program

#### **Principal Investigator:**

Ann Card

**Funding: \$10,725** 

The WERI Advisory Council for Guam has identified two critical water resources needs for research, education and training that have not as yet been fully addressed. They are: (1) the development of a teacher training course about water resources and (2) educational training and outreach programs about the importance of protecting and preserving watersheds and water resources, which as specifically advised "should begin with elementary schools in order to instill the importance of these issues at a young age."

In response to these needs and other indicators as described herein, funds are requested to:

- 1. Develop a continuing education course with the objective of offering an opportunity for Guam elementary and school teachers middle knowledge and awareness of fresh water issues and sufficient science background and instructional methods for effective use of the "Guam Water Kids" program educational for ongoing, extensive classroom use;
- Offer 15 hours of instruction (1-hour continuing education credit) in Fall 2012 to 25 course participants recruited from the Guam school teachers and conducted in a team teaching format using academic and community professionals in "hands on" experiences;
- 3. Chronicle class meetings especially demonstrations in classroom, field discovery and the "learning experiences" developed by course participants to be saved for use in future semesters;
- 4. Survey course participants; evaluate and analyze and report areas for improvements.

The course will be offered in collaboration with the Guam Department of Education (GDOE) for credit under the Professional & International Program (PIP) at the University of Guam. The development and initial offering of the course will be chronicled in order to preserve and allow evaluation of the learning experiences and provide additional teacher/classroom learning materials www.guamwaterkids.com/educators. course will follow the same outline presented in the "Guam Water Kids: an Educational Campaign for Children to Learn about Guam's Water and How to Protect It" and cover the same topics in greater depth.

The administration of the Guam Department of Education is in support of this course and has indicated willingness to collaborate in offering a continuing education course on water resources and the "Guam Water Kids". Specifically, GDOE will provide the venue for class meetings, recruit teachers to enroll in the course, and interface with the UOG Professional & International Programs (PIP) to make the course available for continuing education and professional development credit.

# One-Day Executive/Professional Field Course, with Webpage on Sustainable Management of the Northern Guam Lens Aquifer



#### Funded by: US Geological Survey, Water Institute Program

#### Principal Investigator: John Jenson

**Funding: \$8,970** 

The military buildup and associated economic growth anticipated on Guam over the next decade has raised concerns regarding sustainable management of Guam's groundwater resources. To arrive at appropriate policy, regulations, and management practices and obtain public support it is essential that policy-makers, water resource professionals, and island educators be equipped with an accurate and up-to-date understanding of the essential characteristics of the island's aguifer and the factors that must be considered to frame and implement sustainable management practices. A universal challenge, however, is that policy-makers, community leaders and other professional people have extremely limited time to engage in instructional opportunities. This proposal is for development and delivery of a course that could be completed in a single-day to island policy-makers, agency heads, and other executive-level people, as well as to island water resource professionals and professional educators. It would consist of (1) a single day of intensive personal instruction delivered in the field, with (2) a binder of materials and a supporting webpage containing the instructional materials plus additional references and links to other relevant and useful resources, and forums for maintaining continuing educational interaction and information-sharing.

The proposed program of instruction would consist of at least two separate course offerings in one year. Each offering would consist of a single full day of instruction delivered at selected field sites, with instruction also delivered during transit using handouts and course materials contained in a binder that

would be provided to each participant. Materials for the course will be extracted and modified from existing materials developed for a successful previous engineering professional development course and tailored for the proposed course. In addition, a new permanent web-page will be set up and equipped with a discussion board where former students and other users can engage in discussions or ask questions, etc. New features for the webpage will include additional maps and cross-sections that can be accessed and used by course participants and other users. Each set of users will have access to resources designed to support their various needs: policy makers and senior executives, regulators and managers. technical professionals. secondary school educators.

The scope and objectives of the work include:

- Preparation of instructional materials, including handouts and references to be contained in a binder;
- Delivery of a one-day course in the field, in which course participants travel to selected field-trip stops in a bus, with instruction delivered not only at the field sites, but on the bus during transit to each site;
- 3. Introduction to a webpage containing not only instructional materials but downloadable references and links to other relevant and useful resources:

A forum on the webpage for subsequent correspondence among course participants and instructors to provide a permanent venue for information-sharing and updates on topics of interest.



#### Spatial and Temporal Analyses of the Relationship between Groundwater, Salinity & Rainfall Amounts, Timing, & Intensity in the Northern Guam Lens Aquifer



### Funded by: US Geological Survey, Water Institute Program

#### **Principal Investigators:**

John Jenson & Mark Lander

**Funding: \$36,821** 

The Northern Guam Lens Aquifer (NGLA) provides 80% of Guam's drinking water. Total withdrawal by all producers is currently about 45 million gallons per day (mgd), against a currently estimated sustainable yield of about 80 mgd. The anticipated military buildup during the next decade is expected to require an additional 5-6 mgd of drinking water to support the new military activities alone, and additional economic growth on the island will certainly further increase demand for municipal and private production as well.

Recent study of the temporal trends in salinity show long-term increases in most wells and substantial increases since 2006 at some wells. The reason for the observed increases in the salinity of wells tapping the NGLA is not know. It may be the result of changes in pumping volume and pumping distribution across the aquifer, or changes in the character of Guam's rainfall, which has undergone substantial changes across the decades of the 1990s into the 2000s. There have also been some dramatic changes in Guam's climate during the past two decades (air and sea temperature rise, substantial – 12 cm – sea level rise, and abrupt changes to the typhoon distribution). possible that these climatic changes (whether temporary or permanent) are having (or will have) effects (possibly adverse) to the quantity and quality of the water in the NGLA.

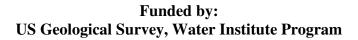
The proposed project will compile and evaluate historical and current data from existing sources to support statistical and graphical analyses of well data and local climate data. Spatial relationships and trends will be identified by using GIS applications to display them on 2-D and 3-D maps of the aquifer and Guam's groundwater production infrastructure. The data will thus be evaluated to determine not only the

current distribution of relatively low- and highchloride zones in the aquifer, but also the historical spatial and temporal trends in the relationships between chloride concentrations in Guam's freshwater lens and production wells on the one hand, and spatial and historical trends in production rates and recharge on the other hand. The resulting graphics, maps, and analyses will published as a WERI technical report, which will be placed on WERI's website. The work will be done primarily in WERI's meteorology and hydrology laboratories, by a WERIsponsored graduate research assistant under the supervision of WERI hydrologists. If separate funding can be obtained from other local and federal sources, this project will be augmented by piloting a new methodology to the determination of chloride profiles in existing and perhaps additional new deep penetrating observation wells. Enhanced climatic monitoring by the local water agency, WERI, and the Guam EPA at well sites across the NGLA can also be leveraged to supply data for the study.

The objectives of this project are to:

- Update the analyses of historical trends in chloride profiles observed in the CWMP observation wells;
- 2. Update the analyses of historical trends in water levels and chloride concentrations documented in Guam's production wells, alongside the record of production rates;
- 3. Compile the rainfall and evaporation histories for the applicable portions of the aquifer;
- 4. Compare the patterns and trends of the data sets.

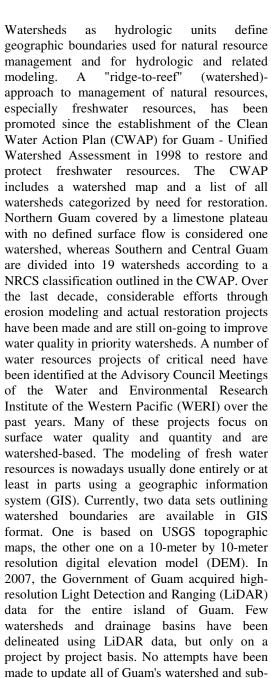
### LiDAR-based Delineation & Hydrologic Modeling of Southern and Central Guam Watersheds



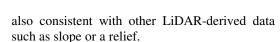
#### **Principal Investigators:**

Maria Kottermair

**Funding: \$13,800** 



watershed boundaries using LiDAR despite the need to have more accurate boundaries that are



This project proposes to create an updated comprehensive hydrologic GIS dataset that includes watershed characteristics in addition to terrain characteristics using 2007 LiDAR data. Such high-resolution and up-to-date geospatial information is going to be a vital resource for researchers, managers, technical staff and others. The specific objectives of the project are to:

- Utilize LiDAR data to create a hydrologic model of Southern and Central Guam that includes watershed and sub-watershed boundaries, flow direction, flow accumulation, river delineation, as well as terrain characteristics, such as slope and aspect;
- 2. Survey major culverts and drainage points along the coast and highways;
- 3. Calculate geometric parameters (area, length) and label watersheds and rivers;
- 4. Prepare report including a tutorial for the hydrologic model and its applications;
- 5. Incorporate data into a web-based educational application and information server;
- 6. Conduct a half-day workshop for government agencies working on watershed management and surface water monitoring.

This project provides important base data for hydrologic and other modeling and defines geographical boundaries for management purposes in conservation efforts. The data set will be made readily available to all entities involved in watershed-related work on Guam through direct distribution, a website, and a workshop on the applications. The utilization of this new data set as a widely-available standard will ensure consistency within and across projects.

### Presenting CNMI Water Kids: Private Elementary/Middle **Schools & Northern Marianas College of Education**

**Outreach/Teacher Relations Program** 

#### **Funded by:** US Geological Survey, Water Institute Program

#### **Principal Investigator: Ann Card**

**Funding: \$13,673** 

Recognizing a need to familiarize teachers and students with the "CNMI Water Kids" water resources educational materials for ages 9-12 and to demonstrate the value of incorporating them into education curricula, WERI funded 11 on-site presentations made to public schools in the CNMI on the islands of Saipan, Rota and Tinian during the Fall 2011 semester. To date, 655 elementary students and their 36 teachers have seen eight presentations on Saipan and one on Rota. A presentation in Tinian and two on Saipan are scheduled. In addition, we presented the "CNMI Water Kids" teaching materials at the CNMI Public School System's (PSS) fall professional development event in October, 2011. Teachers attending the 3-hour workshop were drawn from elementary, junior high and high schools throughout the region.

We are requesting the opportunity to further share the "CNMI Water Kids" materials in Fall 2012 in the following manner:

- Present to 6th graders and their teachers in 8 private schools on Saipan, Rota and Tinian;
- Conduct a workshop or presentation to education majors at the CNMI School of Education in the Northern Marianas College (SoE-NMC) in Saipan;
- Identify a plan for offering CNMI elementary and junior high teachers a 1 credit hour continuing education course in water resources as a collaborative effort with the CNMI PSS;

The proposed study will proceed as follows:

- Contact and offer materials to the administrators of private institutions of learning for approval and scheduling, and likewise with the CNMI SoE-NMC;
- Conduct eight team presentations of the "CNMI Water Kids" to students in private schools and leave participating teachers with educational materials, including the CD presentation, printed copies of the two related Lesson Plans and Activities, and WERI contact information, as appropriate;
- Conduct a survey of participating educators to evaluate the "CNMI Water Kids" presentation and related materials. Include additional questions about specific needs teachers may have and poll their interest in participating in future teacher-training courses in resources protection and conservation. Analyze and report survey results. All contact information to be preserved in facilitate order to future with communication participating educators:
- Conduct presentation(s) to education majors at the SoE-NMC.

Contact the CNMI PSS Chancellor and specialists appropriate education regarding offering a future continuing education course on this topic.

### Development of Water Usage Pattern (Diurnal Demand Pattern) for Saipan Water Distribution System

#### Funded by: US Geological Survey, Water Institute Program

#### **Principal Investigators:**

Shahram Khosrowpanah & Mariano Iglecias

**Funding: \$26,172** 

The US Environmental Protection Agency (EPA) recently stressed that the water treatment system in Saipan, CNMI is still in of improvement. The acknowledged that the lack of safe drinking water is among the top environmental challenges that the EPA found to be facing the CNMI, particularly Saipan. previous assessment, the EPA found Saipan to be the only municipality of its size in the United States without 24-hour water delivery. The agency reported that the water on island is not drinkable due to its high salinity, and water flows through the pipes only a few hours per day for almost half of the island's residents.

One important step in establishing 24-hour water delivery and improving water quality in the system is for the Commonwealth Utility Corporation (CUC) to have a better understanding of how their distribution system delivers water to customers and what improvements are needed meet operational and water quality goals. assist in reaching their goals, the CUC commissioned the University of Guam Water and Environmental Research Institute of the Western Pacific (WERI) to develop a hydraulic model of the Saipan Water System and to train CUC water division staff in the use of that model.

In order to improve the system operation it is necessary to have a good knowledge of the residential and commercial demands being placed on the distribution system and how these demands change during the day and during the month. Without this knowledge it is difficult to develop system operation and to calibrate the hydraulic model of the water system.

This project proposes to better refine estimates of both the quantities and spatial distribution of water demands and how these demands changes with both residential and commercial customers of the Saipan CUC water system.

The specific objectives of this project will be to:

- 1. Determine the average use rate for residential customers in Saipan and to determine the actual use rate for high commercial consumers;
- 2. Develop Diurnal demand pattern (changes of water demand during the day and month) for residential and commercial customers;
- 3. Export the data developed in Step 1 and 2 into the Saipan Water System hydraulic Model, and run the model in extended period simulation mode.

The resulting improvements to the demand estimates and its changes with time will provide the CUC water division the capability to: a) determine the amount of the water that is being lost through the system, b) implement various operational systems for transferring water among the 15-sub regions for providing 24-hour water service to the customers, and c) improve water system maintenance.

.

#### **Environmental Impact of FUDS and Brownfields Sites in**

Watersheds on the Eastern Side of Saipan.
Phase 2: Impact on Aquatic Resources

### Funded by: US Geological Survey, Water Institute Program

#### **Principal Investigators:**

John A. Starmer & Gary R.W. Denton

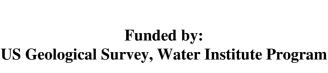
**Funding: \$29,784** 

The massive clean-up and redevelopment of Saipan at the end of WWII presented waste disposal problems that were largely solved by either bulldozing unwanted materials into the ocean, burying them in caves, or dumping them at specific locations on land. Virtually every kind of material used in warfare were among the items disposed of in this way, in addition to demolition and construction debris and other residual materials associated with the rebuilding effort. At the time, little if any thought was given to the impact of these dumpsites on the surrounding environment. As a consequence, the majority of disposal sites that arose out of that period in Saipan's history were soon overgrown by natural vegetation and largely forgotten within the space of a few years. Renewed interest in their existence did not come until almost half a century later following the implementation of the Department of Defense (DOD) Formerly Used Defense Site (FUDS) Environmental Restoration Program in 1986 and the Brownfields Program that evolved out of the Brownfields Revitalization and Environmental Restoration Act of 2001. Shortly thereafter, thirty two confirmed FUDS were identified throughout the CNMI. Twenty three of these were located in Saipan along with forty one other suspected Brownfields sites.

To date, inventories of materials disposed of in the FUDS and Brownfield sites of the CNMI are based largely on visual assessment with unexploded ordnances, munitions and demolition materials ranking among the more obvious wastes present. What little chemical data there are indicate that heavy metals, pesticides, PCBs, organic solvents (TCE, PCE, vinyl chloride, methyl tertiary butyl ether), petroleum and polycyclic aromatic hydrocarbons are the most commonly encountered contaminants. Few studies have attempted to quantitatively delineate the extent of any chemical contamination at these sites and no definitive watershed studies, other than those conducted by WERI along the western seaboard of Saipan, have assessed the impact of any bioaccumulative compounds present (e.g., metals, pesticides and PCBs) on the edible quality of aquatic resources harvested for food in downgradient locations.

The study described herein builds upon the earlier WERI studies by extending them to the eastern seaboard of Saipan where no such information currently exists. It is being conducted in two discrete phases. Phase 1 is currently underway and is examining chemical contaminants in soils from around potentially troublesome dumpsites in watersheds on the eastern side of the island, and along drainage pathways leading to the coast. Phase 2 is the subject of this proposal and will determine contaminant levels in aquatic resources from impacted areas as well as evaluate potential health risks associated with their long-term consumption by local residents. Overall, the study will add significantly to the existing contaminant database and command the interest of all involved with environmental remediation and resource management in the CNMI. It will also provide the necessary foundations for the continued monitoring and assessment of pollution problems in the area. Such information is vital for the overall protection and sustainable development of aquatic resources in Saipan's watersheds and coastal waters.

# Inventory & Assessment of Existing Sewage Treatment Facilities & Excess Sludge Handling Practices in the Federated States of Micronesia



Principal Investigator:
Joe Rouse

**Funding: \$21,407** 

The existing wastewater treatment facilities in the Federated States of Micronesia are not adequately inventoried. Furthermore, the limited information that is available is largely esoteric in nature, being available only to a few persons engaged at the local level. Items of concern include the types of unit processes being used, degrees of treatment being targeted, design capacities, degrees treatment being achieved, and locations where treated effluents are being discharged. equal concern would be the processing of sludge generated at wastewater treatment plants, including the methods being used for treatment and disposal of the sludge (or reuse of bio-solids). In addition, the current conditions of wastewater collection lines and their extent of service coverage and the presence of industrial wastewater inputs are of concern. A concise, detailed inventory of the above items is lacking.

Accordingly, the objective of the proposed project is to compile a technical report with up-to-date information on the existing wastewater collection and treatment systems and sludge handling practices in the major population centers of Yap, Chuuk, Pohnpei, and Kosrae states of the Federated States of Micronesia. The findings of this project would assist in identifying and prioritizing areas where further work is needed to improve wastewater treatment practices. Furthermore, it would be useful as a planning tool by allowing for comparisons of results obtained at different locations throughout the expansive reaches of the Federated States of Micronesia. As a conclusion to the study, an overview will be compiled to tie together the above observations and itemize possible courses of corrective action with a goal of developing sustainable wastewater treatment infrastructures throughout the Federated States of Micronesia.



#### Improving the Weno, Chuuk Water Distribution System Using Hydraulic Modeling & Geographic Information Systems



### Funded by: US Geological Survey, Water Institute Program

#### **Principal Investigators:**

Shahram Khosrowpanah & Leroy Heitz

**Funding: \$27,912** 

Water hours and low delivery pressure have long been a part of the daily lives of the people in the Micronesian Islands. The problems with delivery of adequate supplies of water to the customers at appropriate pressure have become more and more of a challenge to public utilities throughout these islands. Parts of these problems are due to phenomenal growth rate occurring in the island centers. This is particular true on the island of Weno in Chuuk State, Federated States of Micronesia (FSM).

Over the years the Chuuk Public Utility Commission's (CPUC) water distributions system grown without adequate has documentation as to the extent and size of supply and transmission resources and where these resources are located. Just at the turn of the century several new wells were added to the CPUC's water supply system. In 2003 and 2004 investigators from WERI gathered water quality information from all the existing wells and developed a preliminary map of the water delivery system. Since then many changes and additions have made to the delivery system.

This project will result in the development of a set of management and engineering tools, which the planning, operation, and engineering staff at CPUC can use to better plan, operate, and maintain the water delivery system. These tools will assist CPUC develop a water system that can deliver adequate water to all the households in Weno on a continuous basis with sufficient pressure.

The first management tool that will be developed will be a computerized water system network model. This model will be developed using information gathered from previous studies and additional information documenting changes and additions to the system since the original data was gathered. Other information such as system pressure and flows will be gathered as part of the calibration process of this model. The model will be available to the CPUC engineering and planning staffs to help in pinpointing problems areas and to explore operations options for improving system performance. The model will be developed using the free water distribution modeling program "EPANET".

The second tool will be a Geographic Information System based (GIS) inventory of system resources. This GIS system will describe the water sources available, the well systems in place, water storage facilities and major transmission lines in the distribution system. The GIS system will consist of maps showing the location of the various components of the water transmission system and ancillary equipment. The GIS will be available to managers and engineers so that they can explore various scenarios for long range planning for system maintenance and improvements. The GIS will also be available to the operations personnel so that they can maximize their resources for responding to emergencies, planning repairs, and purchasing the inventory of spare parts needed by the utility.



### Identifying Sustainable Water Storage Infrastructure for Atoll Island Communities

#### Funded by: US Geological Survey, Water Institute Program

#### **Principal Investigator:**

John W. Jenson

**Funding: \$12,946** 



Water shortages are a persistent concern for residents of atoll islands. Under normal rainfall conditions, water demand is able to be met by rooftop rain catchment, but prolonged droughts, such as those associated with ENSO events in the western Pacific region, can exhaust water storage, leaving residents dependent on groundwater or imported water. In response to the recommendation by the FSM Advisory Council meeting of October 23, 2006 in Pohnpei, WERI researchers have developed an accurate, readily portable groundwater management spreadsheet tool that is based on results from numerical modeling simulations. Beginning in April and May 2008, and continuing into August 2009, October 2010, and October 2011, the developers of the model presented demonstrations of the groundwater management tool to a limited number of available water resource managers and government officials. presentations also included knowledge transfer of atoll island hydrology and methods to conserve water quantity and water quality on atoll islands. During the previous year, the groundwater management tool was also calibrated against atoll island groundwater observations in the FSM and used to predict the estimated freshwater lens thickness during average rainfall and intense drought conditions for each atoll island within the FSM (Bailey and Jenson, 2011; Bailey et al., 2011).

A complete assessment of water resources available to atoll island communities, however, must include an analysis of store rain catchment water, which is the primary source of potable water for island residents. This project aims at providing such an assessment, and will combine model-calculated available groundwater volumes with available rain catchment volumes. With knowledge of the number

of inhabitants for an atoll island, the water demand per inhabitant, and the daily rainfall, coupled with accurate results of groundwater volumes from groundwater modeling results, a calculation of daily available potable water for the island community during both average rainfall and intense drought conditions can be made. This assessment will be performed within the context of a new spreadsheet tool, derived from the existing groundwater management spreadsheet model, and will provide a readily-portable tool for water resource managers. Upon completion of the spreadsheet tool and publishing an associated user's manual, FSM officials will be trained on the use of the model.

The objectives of this project are hence two-fold. First, it is a research project that uses state-of-theart modeling results as well as field-collected demographic information to obtain available water supply volumes for atoll island communities. Such information is vital for atoll island residents and policy makers in the FSM. Second, it is an information transfer project in which water resource managers and government officials will be provided results of the research within the timeframe of the project. Within this second objective, the water resource managers will be trained to use the new spreadsheet model. This will be done through workshop training, at which time a user's manual for the spreadsheet will also be provided. A poster outlining keys to water management and conservation will also be created for distribution to schools within the FSM. Furthermore, an ongoing technical support relationship will be established between the authors and end-users so that there will be a continuing dialogue to support continued successful use and application of the model to water resource management in the FSM.



#### Water System Leak Detection Training for Pohnpei Utilities Corporation (PUC), Federated States of Micronesia



### Funded by: US Geological Survey, Water Institute Program

### **Principal Investigator:** Shahram Khosrowpanah

**Funding: \$17,848** 

Water system leakage is a serious problem for all utility agencies throughout the Western Pacific. It reduces the performance of the system and represents a big money loss to water utility agencies. The development of modern water distribution systems in the FSM started in 1970 with periodic upgrades sponsored through a series of US capital improvements projects. Despite this, the majority of systems operating today suffer from excess water leakages, some as high as 60% on some islands. Aside from the negative impact on revenues, such losses all too often result in water utility agencies being unable to provide their customer base with a reliable 24hour water service. One relatively rapid and cost-effective means of overcoming this problem is to implement a simple leak detection program with appropriate equipment and training for water utilities personnel. At its 2009 meeting, the FSM Water Resources Advisory Council requested that WERI carry out a leak detection training program on all the major islands of the FSM (Yap, Chuuk, Pohnpei and Kosrae). In keeping with this request, WERI organized a leak detection training program in Kosrae, in 2010. At the recent request of the Pohnpei Utilities Corporation (PUC) funding is hereby sought to conduct a similar training program on the island of Pohnpei, which currently ranks among the most severely affected islands, insofar as norevenue water losses from leaks are concerned. One representative from each of the other islands will participate in the program. We anticipate conducting a similar training program in Yap and Chuuk in future years.

The proposed training will be conducted over a one week period and will provide participants with a workable knowledge of leak detection theory. It will also consider common cause of water leakages in distribution systems and provide participants with hands-on field experience on how to find leaks and fix them. The topics to be presented at this proposed training exercise are summarized below:

- 1. Leak detection theory and how to determine when a leaky survey is required;
- 2. Economic benefits of a leak detection survey;
- 3. How to incorporate a leak detection survey and/or permanent leak detection crew for your water facility;
- 4. How to become familiar with various sounds created by leaks and type of leaks encountered:
- 5. Types of leak detection surveys and proper record keeping;
- 6. Getting familiar with various leak detection equipment and techniques. This will include field demonstrations, leak detection scenarios and exercises, general survey techniques, pinpointing strategies, estimating different kinds of leakages, reporting, and vehicle setup.



### PROJECTS (Completed February 29, 2012)



#### US GEOLOGICAL SURVEY WATER INSTITUTE PROGRAM





#### **GUAM:**

Presenting 'Guam Water Kids': Private, DoDEA School Outreach/Teacher Relations Program

Comprehensive Analysis of Salinity Trends in the Northern Guam Lens Aquifer

Reconstructing the Sea Surface Temperature and Wet-Dry Climate History of Guam

#### **CNMI:**

Environmental Impact of FUDS and Brownfields Sites in Watersheds on the Eastern Side of Saipan. Phase 1: Contaminant Analysis of Soil and Sediments

Presenting 'CNMI Water Kids': Public School Outreach/Teacher Relations Program

Reconfiguration of Saipan's Water Distribution System Model

Water System Leak Detection Training for Saipan, Commonwealth Utilities Corporation (CUC)

#### FSM:

Heavy Metal Status of Soils and Stream Sediments Impacted by Leachate from a Municipal Dump in Yap, Federated States of Micronesia (FSM)

Identifying Watershed Discharge Patterns and Linkages with Ecological Assemblages in Nimpal Area, Yap State, Federated States of Micronesia

Developing Flow Duration Curves for Use in Hydropower Analysis at Ungaged Sites in Kosrae, Federated States of Micronesia

Atoll Water Budget Modeling: Information Transfer and Training for the Federated States of Micronesia

#### OTHER FUNDED PROJECTS

#### NATIONAL WEATHER SERVICE

**Pacific ENSO Applications Center** 

### GUAM BUREAU OF STATISTICS AND PLANS (NOAA)

- a. Degradation/Restoration Assessment of the Piti-Asan Watershed
- b. Development of a Digital Watershed Atlas for Northern Guam

#### **NSF**

Holocene Climate Variability across the Western Pacific Warm Pool (ongoing)

#### **USGS**

Hydrological Database for Northern Guam (ongoing)

#### DIRECT LOCAL FUNDING

- 1. GUAM HYDROLOGIC SURVEY Spatial and Temporal Analysis of Groundwater Contamination on Guam Using GIS Technology
- 2. WATER RESOURCES MONITORING PROGRAM Stream-flow, Sediment Discharge, Rainfall and Groundwater Characteristics Data Collections in Guam (ongoing)



### Presenting 'Guam Water Kids': Private, DoDEA School Outreach/Teacher Relations Program

#### Funded by: US Geological Survey, Water Institute Program



#### **Principal Investigator:**

Ann Card

**Funding: \$7,620** 

Recognizing a need to familiarize teachers with the environmental educational materials for students age 9-12, "Guam Water Kids," and to demonstrate the value of incorporating them into curriculum. WERI funded six onsite presentations in Guam public schools which were conducted during the Fall 2010 semester. Some 1,150 6th grade students and engaged in 40 teachers were The teachers who attended presentations. these sessions received a follow up survey. Preliminary results from this survey indicate that the teachers found the presentation effective, appropriate to grade level, and all indicated they are likely to use the materials on their own in future school terms.

In addition, the "Guam Water Kids" presentation was also screened in fall 2010 at the UOG Conference on Sustainability, in a small group session at the International Reading Association, and at the annual Leadership Forum sponsored by the 4-H youth organization. A number of teachers in attendance requested that the presentation also be made at private schools. Additional interest was shown by members of the home school association, teachers from the gifted and talented GATE programs, and teachers of other grade levels.

Based on this response, we intend to offer the Guam Water Kids presentation to 6th graders in private schools and the Department of Defense school system on Guam by making six presentations in fall 2011. Specifically, we intend to offer the presentation to private schools scheduling them on a first come, first served basis and the DoDEA school system following their guidelines to schedule presentations follow the presentations with an evaluation by educators involved in teaching

subjects related to water resource issues. Pending the acquisition of requested funds, our projected work plan will proceed as follows:

- 1. Contact and present materials to the head administrators for approval and scheduling.
- 2. Conduct six team presentations of the "Guam Water Kids" program led by Ann Card and educational consultant. Leave participating teachers with a packet of the educational materials including the CD presentation, printed copies of the two related Lesson Plans and Activities, and WERI contact information as appropriate.
- 3. Conduct a survey of participating educators to evaluate the "Guam Water Kids" presentation and related lesson plans. Include additional questions about needs teachers may have and specifically poll interest in participating in future teacher-training courses in water resources, a critical need which has been identified by the advisory council. Contact information will be preserved in order to facilitate future communication with educators. Analyze and report survey results

•



#### Comprehensive Analysis of Salinity Trends In the Northern Guam Lens Aquifer

#### Funded by: US Geological Survey, Water Institute Program



**Principal Investigators:** 

John Jenson & Mark Lander

**Funding: \$25,595** 

The Northern Guam Lens Aquifer (NGLA) provides 80% of Guam's drinking water. Total withdrawal by all producers is currently about 45 million gallons per day (mgd), against a currently estimated sustainable yield of about 80 mgd. The anticipated military buildup during the next decade is expected to require an additional 5-6 mgd of drinking water to support the new military activities alone, and additional economic growth on the island will certainly further increase demand for municipal and private production as well. It has now been a full decade since the most recent comprehensive survey of incidence and trends of chloride concentrations in Guam's water production wells. Moreover, the past decade has been relatively dry; some of the reported recent upward trends in chloride in production wells may therefore be driven by natural processes, but no study has yet been undertaken to ascertain how much of the observed increases, if any, may be due to the recent natural decline in recharge. There is thus a compelling need for a new survey, incorporating historical knowledge, to (1) precisely determine the current salinity trends in the freshwater lens and in particular drinking water production wells, (2) investigate the possible causes of the trends, and (3) recommend appropriate responses to the trends to promote sustainable development of additional capacity.

The proposed project will compile and evaluate historical and current data from existing sources to support statistical and graphical analyses. Spatial relationships and trends will be identified by using GIS applications to display them on 2-D and 3-D maps of the aquifer and Guam's groundwater production infrastructure. The data will thus be evaluated to determine not only the

current distribution of relatively low- and highchloride zones in the aguifer, but also the historical spatial and temporal trends in the relationships between chloride concentrations in Guam's freshwater lens and production wells on the one hand, and spatial and historical trends in production rates and recharge on the other hand. The resulting graphics, maps, and analyses will published as a WERI technical report, which will be placed on WERI's website. The work will be done primarily in WERI's meteorology and hydrology laboratories, by a WERI-sponsored graduate research assistant under the supervision of WERI hydrologists. If separate funding can be obtained from other local and federal sources, this project will be augmented by piloting a new methodology to the determination of chloride profiles in existing and perhaps additional new deep penetrating observation wells.

The objectives of this project are to (1) update the analyses of historical trends in chloride profiles observed in the CWMP observation wells, (2) update the analyses of historical trends in water levels and chloride concentrations documented in Guam's production wells, alongside the record of production rates, (3) compile the rainfall and evaporation histories for the applicable portions of the aquifer, (4) compare the patterns and trends of the data sets, and statistically evaluate how (a) the chloride profiles in the observation wells and (b) the chloride concentrations in production wells may be responding to changes in (c) drinking water production rates and/or (d) natural aquifer recharge.



### **Reconstructing the Sea Surface Temperature And Wet-Dry Climate History of Guam**

# 5

### Funded by: US Geological Survey, Water Institute Program

### **Principal Investigators: John Jenson & Mark Lander**

**Funding: \$30,475** 

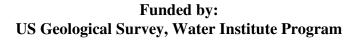
Following the 1997-1998 El Niño, which brought to Guam one of the severest droughts in living memory, the governor and legislature of Guam committed the island to research, development, and maintenance of long-term drought planning and management. Long-term planning has received additional emphasis lately, given the economic and population growth that will accompany the relocation of thousands of US military members and families from Okinawa during the next decade-and-a-half. The Critical Water Resources Research Needs identified by the 2010 Guam Advisory Council, for example, now include (1) developing water budgets for Guam's surface and groundwater watersheds. (2) re-evaluation of sustainable development estimates for the island's principal aquifer, and 3) expanding and updating the rainfall database of Guam to include long-term rainfall variability. In addition, the USGS-NIWR program has encouraged research related to climatic effects on the water cycle. For long-term planning it is necessary to have a long-term record of past climatic cycles, however. Unfortunately, the historical record of El Niño-related rainfall and drought for Guam is very limited, dating back only to the end of World War II.

Climate research has shown that climate trends (e.g., rainfall, drought, sea-surface temperature) in tropical areas correlate well with chemical signatures in the annual growth layers of local corals. In Guam, it is well known that El Niño brings higher sea surface temperature and lower precipitation. Sea surface temperature, for example, which is the best index of El Niño strength, rose 4° C in the Western Pacific in 1997. Guam is fortunate to have robust coral growth in its coastal waters. In August, 2010, WERI researchers extracted a coral core of the central west coast of Guam. Analysis has already begun on this specimen by collaborators at the University of Texas, Austin, and the initial results show that it will be possible to reconstruct

the past sea surface temperature history from this specimen. WERI researchers have also been collecting real-time seawater and temperature data at the sampling site since September 2009. These data will be compared with the 60-year instrumental record, which will provide a basis for interpreting the record through the past two centuries.

The immediate objective is to identify the rhythms and strengths of past El Niño events from Guam coral skeletons and correlate, and correlate them with observed conditions in the current and historical instrumental record. Guam is especially well suited for such work. Previous similar studies lack long-term in situ ocean environment monitoring of coral because academic facilities tend to be remote from study sites. The resources from the proposed project will enable WERI to take advantage of being able to continue ocean environmental monitoring at the coral collection sites. Moreover, WERI researchers are also collecting prehistoric climate data from stalagmites in nearby caves, which when correlated with the coral record, may provide accurate estimates of drought/rainfall cycles for the past several millennia. Ultimately, by combining the coral record with the cave record, WERI researchers and their collaborators at the University of Texas may ultimately produce a very-long-term (10s of thousands of years) record of climate history for the entire West Pacific region. Revealing these dramatic past climate cycles on Guam will allow water resource managers to more reliably predict and model the future climate trends and contribute to the preparation for drought in the future. The proposed project thus provides the seed for a very productive long-term endeavor.

# Environmental Impact of FUDS and Brownfields Sites in Watersheds on the Eastern Side of Saipan. Phase 1: Contaminant Analysis of Soil and Sediments



#### **Principal Investigators:**

John A. Starmer, Brian G. Bearden & Gary R.W. Denton

**Funding: \$29,379** 

The massive clean-up and redevelopment of Saipan at the end of WWII presented waste disposal problems that were largely solved by either bulldozing unwanted materials into the ocean, burying them in caves, or dumping them at specific locations on land. Virtually every kind of material used in warfare were among the items disposed of in this way, in addition to demolition and construction debris and other residual materials associated with the rebuilding effort. At the time, little if any thought was given to the impact of these dumpsites on the surrounding environment. As a consequence, the majority of disposal sites that arose out of that period in Saipan's history were soon overgrown by natural vegetation and largely forgotten within the space of a few years. Renewed interest in their existence did not come until almost half a century later following the implementation of the Department of Defense (DOD) Formerly Used Defense Site (FUDS) Environmental Restoration Program in 1986 and the Brownfields Program evolved out of the Brownfields Revitalization and Environmental Restoration Shortly thereafter, thirty two Act of 2001. confirmed FUDS were identified throughout the CNMI. Twenty three of these were located in Saipan along with forty one other suspected Brownfields sites.

To date, inventories of materials disposed of in the FUDS and Brownfield sites of the CNMI are based largely on visual assessment with unexploded ordnances, munitions and demolition materials ranking among the more obvious wastes present. What little chemical data there are indicate that heavy metals, pesticides, PCBs, organic solvents (TCE, PCE, vinyl chloride, methyl tertiary butyl ether), petroleum and polycyclic aromatic hydrocarbons are the most commonly encountered contaminants. Few studies have attempted to quantitatively delineate

the extent of any chemical contamination at these sites and no definitive watershed studies, other than those conducted by WERI along the western seaboard of Saipan, have assessed the impact of any bioaccumulative compounds present (e.g., metals, pesticides and PCBs) on the edible quality of aquatic resources harvested for food in downgradient locations.

The study described herein builds upon the earlier WERI studies by extending them to the eastern seaboard of Saipan where no such information currently exists. It will be conducted in two discrete phases. Phase 1 is the subject of this proposal and aims to identify potentially troublesome dumpsites in watersheds on the eastern side of the island, along with potential drainage pathways that could facilitate the movement of chemical contaminants downgradient towards the coast. Extensive soil sediment sampling within impacted watersheds and along the coast will delineate the existence and severity of any such contamination. Phase 2 will follow at some later date and determine contaminant levels in resources from impacted areas as well as evaluate potential health risks associated with their long-term consumption. Overall, the study will add significantly to the existing contaminant database and command the interest of all involved with environmental remediation and resource management in the CNMI. It will also provide the necessary foundations for the continued monitoring and assessment of pollution problems in the area. Such information is vital for the overall protection and sustainable development of aquatic resources in Saipan's watersheds and coastal waters.

•



### Presenting 'CNMI Water Kids': Public School Outreach/Teacher Relations Program

#### Funded by: US Geological Survey, Water Institute Program



### Principal Investigator: Ann Card

**Funding: \$17,887** 

The environmental educational materials for students age 9-12 about fresh water resource issues on Saipan, Rota and Tinian, CNMI, have been developed recently. The "CNMI Water Kids" materials emphasize importance of fresh water as a key natural resource, explain hydrological concepts, and introduce a sense of stewardship for conserving and protecting fresh water in the CNMI. These materials include a pre-recorded presentation, teacher's lesson plans and suggested activities, a Chamorro language glossary, and a companion website. The educational materials are correlated to learning standards used by the CNMI Public School System. The materials were developed, in part, to support outreach efforts by WERI. There is a need to familiarize teachers with the materials and demonstrate the value of incorporating them into curriculum. Working directly with these educators will increase awareness of WERI as a resource for water related issues and will open opportunities for WERI to engage educators in the future. As materials are employed and as teachers become engaged in water resource issues, an evaluation is needed to assess the effectiveness of the "CNMI Water Kids" materials and to explore additional needs teachers may report such as a willingness to participate in water related courses for educators which may be developed in the future.

Specifically, we intend to follow the public schools' chain of approval, schedule a presentation targeted to reaching the 6th graders at each public elementary school (9 on Saipan, 1 on Rota, 1 on Tinian) and follow the presentations with an evaluation by educators

involved in teaching subjects related to water resource issues. Procedures include:

- Contact and present materials to the CNMI Public School System's Chancellor's Office for approval as required and schedule presentations to all sixth grade sections to be conducted in the fall 2011 semester.
- Conduct 11 team presentations of the "CNMI Water Kids" program led by Ann Card to include the educational consultant Jennifer Berry and one technical assistant. Leave participating teachers with a packet of the educational materials including the CD presentation, printed copies of the two related Lesson Plans and Activities, and WERI contact information as appropriate.
- Conduct a survey of participating educators to evaluate the "CNMI Water Kids" presentation and related lesson plans. Include additional questions about needs teachers may have and specifically poll interest in participating in future teacher-training courses in water resources, a critical need which has been identified by the advisory council. The survey will be conducted online with an "on paper" option in order to facilitate participation. Contact information will be preserved in order to facilitate future communication with educators.
- Analyze and report survey results.
- Make any appropriate adjustments to existing "CNMI Water Kids" materials indicated by educators' assessments.

.



#### Reconfiguration of Saipan's Water Distribution System Model

### Funded by: US Geological Survey, Water Institute Program



#### **Principal Investigators:**

Shahram Khosrowpanah, Leroy F. Heitz, & Mariano R. Iglecias

**Funding: \$26,355** 

Water hours and low delivery pressure have long been a part of the daily lives of the people in the islands of the Western Pacific. In Saipan, Commonwealth of the Northern Mariana Islands (CNMI), large investments have been made in system improvements, but delivery problems still exist. A stated goal of the CNMI government is to provide 24-hour water to all residents served by the Commonwealth Utilities Corporation (CUC) water system.

Recently, Stipulated Orders have been filed in the US District Court for the Northern Mariana Islands to compel the utility company to adhere to federal regulations governing water, sewer, and power (Eaton, 2008). As part of this act, CUC should develop a hydraulic model of the water distribution system that will be used for system improvement, system operation, and future system expansion.

Researchers at the University of Guam Water and Environmental Research Institute of the Western Pacific (WERI) developed computerized models of each of the fifteen sub-regions of the CUC water system using the Haestad WaterCAD water system modeling program. Later on, they developed a source, transmission and storage model of the Saipan water system, and a GIS data base of the system. Recently CUC has been added many additional sources of water, new tanks and pipes have been added to the system, and system operation has been changed. To comply with the stipulated order and enable CUC to provide a 24-hour water service, there is a need to reconfiguring the skeleton model of the water distribution system reflecting new changes in physical and operation of the system. The goal of this project is to:

- 1. Gather new data on the physical and hydraulic description of all the new water system development for the last three years.
- 2. Connecting the sub-region according to the new CUC water routing plans.
- 3. Input the water production to the model and run the model in steady state and time simulation modes.
- 4. Export the information from Saipan's Haestad model into the GIS layers.
- 5. Updating the GIS data base and develop the most efficient and cost effective means of transmitting water from water supply rich regions to those that have supply shortages.

The benefit to the CUC will be the ability to: a) determine the amount of water that is being lost through the system (un-accounted for), b) implement various operational systems for transferring water among the 15-sub region for providing 24-hour water service to the costumers, and 3) comply with stipulation order.

### Water System Leak Detection Training for Saipan, Commonwealth Utilities Corporation (CUC)

### Funded by: US Geological Survey, Water Institute Program

### **Principal Investigator:**Shahram Khosrowpanah

**Funding: \$14,180** 

Water system leakage is a serious problem for all utility agencies throughout the Western Pacific. It reduces the performance of the system and represents a big money loss to water utility agencies. development of modern water distribution systems for most of the islands in this area started in 1970 with periodic upgrades sponsored through a series of US capital improvements projects. Despite this, the majority of systems operating today suffer from excess water leakages, some as high as 60% on some islands. Aside from the negative impact on revenues, such losses all too often result in water utility agencies being unable to provide their customer base with a reliable 24-hour water service. One relatively rapid and cost-effective means of overcoming this problem is to implement a simple leak detection program with appropriate equipment and training for water utilities personnel. At the 2010 Water Resources Advisory Council meeting in the CNMI, the Saipan Commonwealth Utilities Corporation (CUC) requested that WERI carry out a leak detection training program for their water distribution system. This proposal seeks funding to implement such a training program on the island of Kosrae, which currently ranks among the most severely affected islands, insofar as norevenue water losses from leaks are concerned.

The proposed training will be conducted over a period of one week and will provide participants with a workable knowledge of leak detection theory. It will also consider common cause of water leakages in distribution systems and provide participants with hands-on field experience on how to find leaks and fix them. The topics to be presented at this proposed training exercise are summarized below:

- 1) Leak detection theory and how to determine when a leaky survey is required.
- 2) Economic benefits of a leak detection survey.
- 3) How to incorporate a leak detection survey and/or permanent leak detection crew for your water facility.
- 4) How to become familiar with various sounds created by leaks and type of leaks encountered.
- 5) Types of leak detection surveys and proper record keeping.
- 6) Getting familiar with various leak detection equipment and techniques.

Field demonstration and actual leak detection scenarios and exercises. This will include field demonstration, general survey, general pinpointing, emergency pinpointing, estimating leakage, reporting, and vehicle setup



#### Heavy Metal Status of Soils and Stream Sediments Impacted by Leachate from a Municipal Dump in Yap State, Federated States of Micronesia

#### Funded by: US Geological Survey, Water Institute Program



#### Principal Investigator: Christina Fillmed

**Funding: \$4,500** 

The main public dump in Yap State, FSM, is an open, unsanitary facility located approximately 2 miles west of Colonia in the municipalities of *Rull* and *Dalipebinaw*. It was officially opened by the State government in the late 1970s and has served as the main repository of non-segregated wastes from Yap Proper/Main Island since then. The dump receives around 4 tons of garbage and other residential wastes per day from Colonia town area and surrounding rural communities. Currently, it covers an area of approximately 1,460 square meters, and rises to a height of 10 meters at its highest point.

The dump is maintained by the Department of Public Works & Transportation who focuses largely on trash compaction and site stability. While soil cover is used to reduce odor, flies and vermin, it is applied only intermittently and largely inadequate. Of far greater concern, however, is the fact that the dump is not lined and there are no leachate retention systems in place. As a consequence, leachate that exudes at intervals around the dump perimeter during wet weather conditions flow down gradient into a nearby stream known as Lul nu Tamthaw. This stream flows east for about 1 km before emptying into a forest of mangroves at the coast. Both the stream and the mangroves are popularly used by local residents for fishing, food gathering and recreational activities. The potential impact of the raw leachate on aquatic resources in these areas has been of longstanding concern to the people of Yap both from an ecological and human health standpoint.

The proposal described herein seeks funding to perform preliminary heavy metal analysis of soil and stream sediments down gradient of the Yap dump and addresses a critical need recently identified by the FSM-WERI Advisory Council Meeting at their annual meeting in Yap. Heavy metals are common contaminants of concern in unmitigated leachate flows from such solid waste facilities as the one described above. Moreover, certain metals some such as lead, cadmium and mercury are highly persistent poisons that are readily accumulated by fish, shellfish, crustaceans and other aquatic resources commonly harvested for food.

Soil samples will be collected for heavy metal analysis at strategic points around the dump perimeter and down gradient of the facility. Sediments from the impacted *Lul nu Tamthaw* stream (upstream and downstream of the dump) will also be examined at discrete intervals between the dump and the coast. All Chemical analysis will be performed by the WERI Water Quality Testing Laboratory at the University of Guam where adequate facilities and infrastructure exist.

Results are especially crucial at this juncture in view of heightened community concerns, as well as need for baseline information to aid Government & Non-Government planning for improved management and rehabilitation of the dump site over the next five years. The project receives support from the Department of Public Works & Transportation and the Safe Disposal Management Group which leads improvement efforts in the State. This project follows current efforts for information gathering and collection in and relating to the current dump site and its possible effects on the surrounding environment and people.



#### Identifying Watershed Discharge Patterns and Linkages with Ecological Assemblages in Nimpal Area, Yap State Federated States of Micronesia



### Funded by: US Geological Survey, Water Institute Program

### Principal Investigators: Peter Houk & Yimnang Golbuu

**Funding: \$20,240** 

Throughout Micronesia the impacts of land-based sources of pollution to nearshore marine resources are increasing in severity. Numerous conservation planning documents cite land-based pollution among the highest priority items for improved science and management to address, evidenced through WERI's 2010 critical needs list. Briefly, much of the scientific insight to date surrounding land-based pollution and coral reef assemblages has emerged through examining 'heavily polluted' locales and drawing comparisons with 'pristine' locales to define somewhat obvious conditions on reef assemblages that are associated with watershed Yet, throughout Micronesia overwhelming majority of sites lie somewhere between these extreme pollution endpoints. It is critical that we collectively build upon the science to identify more relevant thresholds for efficiently identifying and quantifying sources of water quality impairment. This should include building new science and using the existing body of evidence to approach numerous, site-specific management needs that exist.

Here, we propose to conduct coupled water quality and ecological sampling in Yap State, along the coastline associated with the Nimpal marine conservation area (MCA). The MCA was established in May 2008 by the community to address growing concerns of marine resource depletion and declining coral reef 'health'. Our project would build upon an existing communityled watershed project awarded by the Micronesian Conservation Trust (MCT) that led to the general characterization of discharge patterns and relative volumes of freshwater input, both inside and outside of the MCA. As a result of MCT-funded efforts, the extent of each sub-drainage is becoming better defined, paving the way for enhanced data collection within each to identify where, and what type of improvements to community-based

management will best facilitate success. Here we propose to:

- Build a better statistical understanding of the pertinent water quality and discharge patterns in the nearshore environment,
- Enhance water quality data collection to begin approaching sub-drainage patterns,
- Draw affinities with the contemporary seagrass and macroalgae assemblages.

Following these steps our project aims to approach local concerns regarding macroalgae proliferation over the years. The proposed methods are all collaborative in nature, with an underlying theme of producing sound science through partnerships that build local capacity. All data collection will be conducted with community-based monitoring teams that already have positive relationships with both principle investigators (PI's). Methods include:

- Surface current data collected using GPS-mounted drones,
- Water quality profiles collected using high-resolution, continuously-recording, water quality instrumentation. These data would be integrated with locational data to yield GIS layers for interpretive purposes,
- Enhanced nutrient sampling of priority nearshore waters,
- Ecological data collection to investigate ecological-environmental coupling.

Initially habitat maps will be created that will define the boundaries of relevant ecological assemblages. For this project we will focus on submerged aquatic vegetation habitats, and will establish several study locations in the project vicinity, parallel to shore. Each study site will consist of 5 x 50 m transect lines where replicate estimates of seagrass and macroalgae abundances, and associated datasets described within, are derived with statistical confidence.



#### Developing Flow Duration Curves for Use in Hydropower Analysis at Ungaged Sites in Kosrae, Federated States of Micronesia



### Funded by: US Geological Survey, Water Institute Program

#### **Principal Investigators:**

Shahram Khosrowpanah & Leroy F. Heitz

**Funding: \$23,462** 

The cost and availability of energy resources is one key factor in the economic development and quality of life of any developing country. This is especially true in the Kosrae, Federated States of Micronesia (FSM), where essentially all of the energy produced is from costly, non-renewable, and potentially environmentally damaging fossil fuel (oil) resources. The cost of fuel to operate the local power plant has risen dramatically over the past years and no doubt will continue to rise in the future. With these increases of fuel costs, it becomes more and more important to explore other means of providing energy to the islands power grid.

Kosrae is blessed with an abundance of surface water resources and because of the extreme topography of the island many of these streams have very high slopes. This combination of abundant streamflow and high stream gradient or slope is ideal for the application of run-of-riverhydropower development. This kind of hydropower development the has least environmental impact and is generally less capital intensive than typical hydropower plants built in conjunction with high dams with large amounts of water storage. While in general hydropower plants are high in first cost, the cost per kilowatt hour of energy production is lower than fossil fuel plants and has the advantage of remaining relatively stable over the life of the project.

In order to explore the feasibility of using hydropower as an additional energy source for Kosrae, it is necessary to be able to define the variability of flow available in the streams where the hydropower plants might be constructed. This is normally done by direct analyses of streamflow data for the stream in question or by applying some sort of inferential techniques from

a gaged to an ungaged stream or from a gaged location on a steam to an ungaged location on that same stream. What is needed in Kosrae is a better means of predicting the variability of flow at ungaged locations that are likely to become candidate sites for future water resources development.

The results of this project will be the development of a means of predicting flow duration curves at ungaged sites in Kosrae. All of the major streams of the island will be divided into stream reaches, or homogenous sections of a steam, that have similar flow properties. These reaches will be identified on maps developed from the detailed Geographic Information System (GIS) map inventory of Kosrae available at WERI. Various statistical and analytical methods will be applied to the existing streamflow data and physically characteristics of the reaches in order to predict the streamflow in each stream reach.

The final results will be a series of GIS maps of the streams of Kosrae with each stream reach identified. By selecting a reach on the provided GIS maps, the user will be able to obtain the average flow in a reach. Those wishing to explore the feasibility of hydro power at the site will be able to enter the average flow information into a simple spreadsheet application which will be provided as part of the study. This application will allow the user to explore various turbine sizing and economic consideration to determine the preliminary feasibility of developing a hydropower facility at a particular site.



#### Atoll Water Budget Modeling: Information Transfer and Training for the Federated States of Micronesia



### Funded by: US Geological Survey, Water Institute Program

Principal Investigator: John Jenson

**Funding: \$10,300** 

Water shortages are a persistent concern for residents of atoll islands. Normally, water demand is met by rooftop rain catchment, but prolonged droughts, such as those associated with ENSO events in the western Pacific region, can exhaust water storage, leaving residents dependent on groundwater or imported water. In response to the recommendation by the FSM Advisory Council meeting of October 23, 2006 in Pohnpei, WERI researchers developed an accurate and practical saltwater intrusion and groundwater evaluation model for atoll islands in the FSM. During 2008 and 2009, the developers of the model presented initial demonstrations to a limited number of available water resource managers and government officials on Yap and Pohnpei. Use of the model to predict the amount of fresh groundwater during average seasonal climatic conditions as well as periods of intense drought for the atolls of the FSM was carried out during the summer of 2010, and results of this analysis, along with additional training on atoll island geology and hydrology, were presented to FSM officials on Pohnpei in October 2010. During this year's Advisory Council meeting on October 5, 2010, on Pohnpei, council members specifically requested further training and presentation of results to be given next year on Chuuk, which contains 11 of the 32 atolls in the FSM. (Item III.5, Education and Professional Training, FSM Critical Water Resources Research, Education And Training Needs: Continue Atoll Groundwater Modeling workshops in all FSM States with atoll islands.)

This is an information transfer project in which end-users will be trained by WERI instructors on the derivation of the model. the operation of the model, the application of the model to estimate the responses of atoll island aquifers in the Caroline Islands to expected types of seasonal and interannual changes in rainfall, and finally results of the model when applied to specific FSM atoll islands. Application of the model thus also meets and additional identified need to continue the development of appropriate groundwater management plans for low and high islands throughout the FSM (Item II.4, Water Quantity Projects).

The objective is to train users of the model so that they can independently operate it and interpret the results. Training will be tailored for application of the model to the atolls of Chuuk. Such use may include making forecasts of the effects of selected changes in rainfall on atoll islands affected by significant natural events, such ENSOdriven droughts, tropical storms, or washover events. A second objective is to establish an ongoing technical support relationship between the authors and users so that there will be a continuing dialogue to support continued successful use and application of the model to water resource management in the Federated States of Micronesia.



# **Environmental Science Graduate Program University of Guam**



The Environmental Science Program is designed to provide students with an appreciation of the interdisciplinary nature of environmental problems that exist in the world today and prepare them for professional employment, teaching, or advanced studies in diverse areas of environmental science, or related disciplines. The program also serves working professionals in local schools, government agencies and the private sector who are seeking career advancement and/or professional enrichment, e.g., educators, regulators, administrators and planners.

The interdisciplinary focus of the program is intended to train students to identify and understand environmental problems and exercise sound judgment in effecting their remediation. This is accomplished through a careful blend of core courses and electives in an integrated teaching-research approach. Students are required to conduct a research project and document their study in thesis form. They are encouraged to present their findings in a variety of forums (e.g., society meetings, conferences, workshops, seminars, peerreviewed journals, technical reports, newsletters and the local newspaper). Students also have the opportunity to serve out an internship with a local environmental or engineering firm, or an appropriate Government of Guam or Federal Government Agency. them to gain professional permits problem solving skills in the environmental arena. Students who graduate from the MS program can,

therefore, reasonably expect to enter professional employment in a variety of areas in the public and private sectors where an understanding of the complex interdisciplinary scientific, social, and political dimensions posed by environmental problems is increasingly necessary.



Graduate students in a WERI hydrology class calculate stream flow of a local river

The Environmental Science Program strives to promote educational and service projects within island communities of the Western Pacific, and attract a broadly based group of scholars committed to seeking answers to the many environmental questions that are arising in developing island nations of the tropical Pacific Basin. Areas of faculty expertise center around three broad areas of concentration namely, biology-ecology, geosciences and engineering, and management. Further information may be obtained from the Program Chair, Dr. Miller, Ross 'phone: 671-735-2141, e-mail: rmiller@uguam.uog.edu.



### **Pre Engineering Program University of Guam**



Engineers are society's problem solvers. They take the theoretical ideas of the scientist and bring them into reality in today's world for the benefit of mankind. Engineers are involved with projects that vary from the design and construction of transportation systems to the planning of the space stations of the future. Nearly all aspects of our lives are touched by the projects worked on by people in the various engineering fields.

### WHAT IS PRE-ENGINEERING AT THE UNIVERSITY OF GUAM?

The University of Guam offers a program in Engineering Science that parallels the engineering programs offered during the first two years at major colleges and universities.

The first two years of engineering study places emphasis on learning the tools and theories and providing the background for all engineering fields. Rigorous studies in mathematics and the physical sciences are required of all students. Students are also required to take courses in the social sciences and humanities to round out their educational experience.

Each fall semester the University of Guam offers course titled a "INTRODUCTION TO ENGINEERING". This course is designed to acquaint students to the engineering profession. Discussions are held on all of the various engineering fields. Educational and professional registration requirements Various guest are also introduced. speakers relate their experiences in the real world of engineering. Finally,

students get a taste of the problemsolving techniques used by engineering students and practicing engineers.

#### WHAT IF I HAVE A WEAK BACKGROUND IN MATHEMATICS AND THE PHYSICAL SCIENCES?

Engineering requires a strong aptitude for both math and science. For students with these kinds of aptitudes but with weaknesses in prior training, there are remedial classes available to help bring the student up to a competitive level. These students will require more than the normal two years to complete the Pre-Engineering Program.



Students in WERI computer/GIS lab

#### WHERE TO GET MORE INFORMATION

For more information on the Pre-Engineering Program and the soon to be built School of Civil and Environmental Engineering, contact the Dean of the College of Natural and Applied Sciences, at the University of Guam or Program Coordinator, **Dr. Shahram Khosrowpanah**, 'phone: 671-735-2685,

e-mail: khosrow@uguam.uog.edu



#### RECENT PUBLICATIONS BY WERI FACULTY AND ASSOCIATE INVESTIGATORS



(2000-2011)

#### WERI TECHNICAL REPORTS

#### 2011

- Bell, T., Endo, T., Jenson, J.W., Bell, R., and Lander, M.A. (2011). Pneumatic Underwater Drill for Extracting Coral Cores, *Water and Environmental Research Institute (WERI) Technical Report*, No. 135: 18 pp.
- Bell, T., Jenson, J.W., Lander, M.A., Randall, R.H., Partin, J.W., Hardt, B.F., and Banner, J.L. (2011). Coral and Speleothem *in situ* Monitoring and Geochemical Analysis: Guam, Mariana Islands, USA, *Water and Environmental Research Institute (WERI) Technical Report*, No. 136: 70 pp.
- **Luo, Q. C. and Khosrowpanah, S. (2011).** Continuing Calibration and Application of LUOM in the Southern Guam . *Water and Environmental Research Institute (WERI) Technical Report*, No. 131: 72pp (in press).

#### 2010

- **Denton, G.R.W., Trianni, M.S. and Tenorio, M. (2010).** Impact of Land-Based Sources of Pollution on Coastal Water Quality of Saipan, Commonwealth of the Northern Mariana Islands (CNMI): Arsenic, Mercury and PCBs in Popular Table Fish from Saipan Lagoon. *WERI Technical Report* No. 130: 98 pp.
- **Heitz, L.F. and Khosrowpanah, S. (2010).** Prediction of Flow Duration Curves for Use in Hydropower Analysis at Ungaged Sites in Pohnpei, FSM. *WERI Technical Report* No. 129: 24 pp.
- **Khosrowpanah, S., Wen, Y. and Kottermair, M. (2010).** Spatial Distribution of Badlands in the Ugum Watershed: Characterization and Temporal Analysis. *WERI Technical Report* No. 126: 29 pp.
- **Luo, Q.C. and Khosrowpanah, S. (2010).** Calibration and Application of LUOM in Southern Guam Watersheds with and without Flow Data. *WERI Technical Report* No. 128: 87 pp.

#### 2009

- **Habana, N., Heitz, L.F., Olsen, A.E. and Jenson, J.W. (2009)**. Vadose Flow Synthesis for the Northern Guam Lens Aquifer. *WERI Technical Report* No. 127: 231 pp.
- Wen, Y., Khosrowpanah, S. and Heitz, L.F. (2009). Land Cover Assessment for Southern Guam. in Guam. WERI Technical Report No. 125: 33 pp.
- Wen, Y., Khosrowpanah, S. and Heitz, L.F. (2009). Watershed Land Cover Change in Guam. WERI Technical Report No. 124: 38 pp.

#### 2008

- Denton, G.R.W., Bearden, B.G., Houk, P., Starmer J.A. and Wood H.R. (2008). Heavy Metals in Biotic Representatives from the Intertidal Zone and Nearshore Waters of Tanapag Lagoon, Saipan, Commonwealth of the Northern Mariana Islands (CNMI). WERI Technical Report No. 123: 50 pp.
- Bailey, R.T., Jenson, J.W. and Olsen, A.E. (2008). An Atoll Freshwater Lens Algebraic Model for Groundwater management in the Caroline Islands. *WERI Technical Report* No. 120: 35 pp.
- Bailey, R.T., Jenson, J.W. Rubinstein, D. and Olsen, A.E. (2008). Groundwater Resources of Atoll Islands: Observations, Modeling and Management. *WERI Technical Report* No. 119: 83 pp.
- **Heitz, L.F., Khosrowpanah, S. and Iglecias, M. (2008).** Development of Junction Water Demands for the Saipan Water Distribution System Numerical Model. *WERI Technical Report* No. 122: 37 pp.
- Hoffman, S.M., Jenson, J.W., Moran, D.C., Denton, G.R.W., Wood, H.R. and Vacher, H.L. (2008). Background Fluorescence in Guam's Coastal Waters. *WERI*

*Technical Report* No. 118: 39 pp.

#### 2007

- **Keel, T.M., Mylroie, J.E. and Jenson, J.W. (2007).** A Preliminary Report on the Sabana *Technical Report* No. 121: 48 pp.
- Wuerch, H.V., Cruz, B.C. and Olsen A.E. (2008). Analysis of the Dynamic Response of the Northern Guam Lens Aquifer to Sea level Change and Recharge. *WERI* Watershed/Talakhaya Springs System Rota (LUTA), CNMI. *WERI Technical Report* No. 114: 26 pp.
- **Khosrowpanah, S., Heitz, L.F. Wen Y. and Park, M. (2007).** Developing a GIS-Based Soil Erosion Potential Model of the UGUM Watershed. *WERI Technical Report* No. 117: 95 pp.

MacCracken, R., Jenson, J.W., Heitz, L.F., Rubinstein, D.H. and Mylroie, J. (2007). Water Resource Analysis of Fais Island, Federated States of Micronesia. *WERI Technical Report* No.111: 41 pp.

#### 2006

- **Denton, G.R.W., Kelly, W.C., III, Wood, H.R. and Wen, Y. (2006)** Impact of Metal Enriched Leachate from Ordot Dump on the Heavy Metal Status of Biotic and Abotic Components in Pago Bay. *WERI Technical Report* No. 113: 68 pp.
- **Keel, T.M., Mylroie, J.E., and Jenson, J.W.** (2006). The Caves and Karst of ROTA Island, Commonwealth of the Northern Mariana Islands. *WERI Technical Report* No. 107: 183 pp.
- **Krishnapillai, M.V., Scheidth, T. and Fillmed, C. (2006).** Qualitative Examination of Groundwater from Yap and Neighboring Islands. *WERI Technical Report* No. 115: 27 pp.
- **Taboroši, D. (2006).** Karst Inventory of Guam, Mariana Islands. *WERI Technical Report* No. 112: 214 pp.

#### 2005

- Denton, G.R.W., Sian-Denton, C.M., Concepcion, L.P. and Wood, H.R. (2005). Nutrient Status of Tumon Bay in relation to Intertidal Blooms of the Filamentous Green Alga, *Enteromorpha clathrata*. WERI Technical Report No. 110: 60 pp.
- Denton, G.R.W., Wood, H.R., Wen, Y., Golabi, M. and Iyekar, C. (2005). Mobilization of Aqueous Contaminants Leached from Ordot Landfill in Surface and Subsurface Flows. *WERI Technical Report* No. 108: 83 pp.
- **Khosrowpanah, S. and Jocson, J.M.U. (2005).** Environment Assessment for Ugum Watershed. *WERI Technical Report* No. 109: 53 pp.

#### 2004

- **Keel T.M. and Jenson, J.W. (2004)**. Preliminary Report on the Caves and Karst of ROTA (LUTA), CNMI. *WERI Technical Report* No. 105: 113 pp.
- **Lander, M.A.** (2004). Rainfall Climatology for Saipan: Distribution, Return-Periods, El Nino, Tropical Cyclones, and Long-Term Variations. *WERI Technical Report* No. 103: 59 pp.
- **Lander, M.A. and Khosrowpanah, S. (2004).** Rainfall Climatology for Pohnpei Island, Federal State of Micronesia. *WERI Technical Report* No. 100: 58 pp.

- McDonald, M.Q. and Jenson, J.W. (2003). Chloride History and Trends of Water Production Wells in the Northern Guam Lens Aquifer. WERI Technical Report No. 98: 70 pp.
- Moran, D. and Jenson, J.W. (2004). Dye Trace of Groundwater Flow from Guam International Airport and Harmon Sink to Agana Bay and Tumon Bay Guam. *WERI Technical Report* No. 97: 38 pp.
- **Stafford, K. and Jenson, J.W. (2004).** Karst Geology of Aguijan and Tinian, CNMI. *WERI Technical Report* No. 106: 239 pp.
- **Taboroši, D., Jenson, J.W. and Mylroie, J.E. (2004).** Karst Features of Guam Mariana Island. *WERI Technical Report* No.104: 28 pp.

- **Khosrowpanah, S. and Heitz, L.F. (2003).** Slow Sand Filter Conceptual Design for the Federal States of Micronesia FSM. *WERI Technical Report* No. 101: 23 pp.
- **Lander M.A. and Guard, C.P. (2003).** Creation of a 50-Year Rainfall Database, Annual Rainfall Climatology, and Annual Rainfall Distribution Map for Guam. *WERI Technical Report* No. 102: 31 pp.
- **Stafford, K., Mylroie, J.E. and Jenson, J.W. (2003).** Karst Geology and Hydrology of Tinian and Rota (Luta), CNMI. *WERI Technical Report* No. 96: 29 pp.

#### 2002

- **McDonald M.Q. (2002).** Nitrate-Nitrogen Concentrations in the Northern Guam Lens and Potential Nitrogen Sources. *WERI Technical Report* No. 95: 41 pp.
- Scheman, N.D., Khosrowpanah, S., Golabi, M. and Heitz, L.F. (2002). Identification of Erosion Process and Sources of Exposed Patches in the Lasa Fua Watershed of Southern Guam. *WERI Technical Report* No. 99: 77 pp.

- Denton, G.R.W., Bearden, B.G., Concepcion, L.P., Siegrist, H.G., Vann, D.T. and Wood, H.R. (2001). Contaminant Assessment of Surface Sediments from Tanapag Lagoon, Saipan. *WERI Technical Report* No. 93: 145 pp.
- **Heitz, L.F., Habana, N.C. and Raza, J. (2001).** Designing Your Rainwater Catchment and Storage System for Rainwater Catchment Systems in Saipan CNMI. *Water Information Bulletin* No. 3: 22 pp.
- **Khosrowpanah, S. and Heitz, L.F. (2001).** FSM Rainfall Erosivity Factors for Selected Islands in the Federated States of Micronesia. *WERI Technical Report* No. 92: 50 pp.

- Khosrowpanah, S., Heitz, L.F. and Beausoliel, C.G. (2001). The Application of Slow Sand Filtration Technology for Kosrae State, Federated States of Micronesia: A Pilot Study. WERI Technical Report No. 91A: 192 pp.
- **Lander, M.A.** (2001). Responses of Well Water Levels on Northern Guam to Short-Term and Long-Term Variations of Rainfall and Tide. *WERI Technical Report* No. 94: 41 pp.

**Khosrowpanah, S. and Taboroši, D. (2000).** Environmental Impact Statemen:t Inarajan River Dam River. *WERI Technical Report* No. 91: 41 pp.

# JOURNAL ARTICLES

# 2012

- **Desai, C.S., Sane, S., and Jenson, J.W., (2012)**. Constitutive modeling including creep and rate-dependent behavior, and testing of glacial tills for prediction of motion of glaciers: *International Journal of Geomechanics* (in press).
- Gong, J., Y. Yue, J. Zhu, Y. Wen, Y. Li, J. Zhou, D. Wang and C. Yu (2012). Impacts of Wenchuan Earthquake on the Chaping River Channel Change, *International Journal of Remote Sensing* (in press).
- Morrison, R. J., Denton, G.R.W., Bale-Tamata, U. and Grignon, J. (2012). Anthropogenic Biogeochemical Impacts on Coral Reefs in the Pacific islands An Overview. *Deep-Sea Research II Special Issue* (in press).
- Partin, J.W., Jenson, J.W., Banner, J.L., Quinn, T.M., Taylor, F.W., Sinclair, D., Lander, M.A., Bell, T., Miklavič, B., Jocson, J.M.U., Hardt, B., and Taboroši, D. (2012). Relationship Between Rainfall Variability, Cave Dripwater and Stalagmite Geochemistry in Guam, USA. *Earth and Planetary Science Letters* (in press).
- Sinclair, D., Banner, J.L., Taylor, F.W., Partin, J.W., Jenson, J.W., Mylroie, J.E., Goddard, E., Quinn, T.M., Jocson, J.M.U., and Miklavič, B. (2012). Magnesium and Strontium Systematics in Tropical Speleothems from the Western Pacific: *Chemical Geology* (in press)
- Sinclair, D., Banner, J.L., Taylor, F.W., Partin, J.W., Jenson, J.W., Mylroie, J.E., Goddard, E., Quinn, T.M., and Jocson, J.M.U. (2012). Magnesium and Strontium Systematics in West Pacific Speleothems *Quatenary Science Reviews* (in press).
- Wen, Y., Khosrowpanah S. and Heitz L.F. (2012). Land Cover Change of Watersheds in Southern Guam from 1973 to 2001, *Environmental Monitoring and Assessment* (DOI 10.1007/s10661-010-1760-5, in press).
- Wen, Y. (2012). Impacts of Human Activities on Groundwater Quality in Guam, Mariana Islands, *International Journal of Environmental, Cultural, Economic and Social Sustainability* (in press).

#### 2011

**Guard, C.P. and Lander, M.A. (2011).** Regional Climates, Northwest Pacific, Micronesia [in "State of the Climate in 2010"]. Bulletin American Meteorological Society, 92 (7): S224-S227.

- **Denton, G.R.W.** (2011). Good Fish Bad Fish: The Mercury Dilemma. *Journal of Micronesian Fishing*. Spring 2011 Issue.
- Denton, G.R.W. Trianni, M.S., Bearden, B.G., Houk, P.C. and Starmer J.A. (2011). Tracking Down an Unusual Source of Mercury Enrichment in Fish from Saipan Lagoon, Saipan, Commonwealth of the Northern Mariana Islands. *Progress in Environmental Sciences and Technology*, Vol. III: 983--997.

- **Bailey, R.T., Jenson, J.W. and Olsen A.E. (2010)**. Estimating the Groundwater Resources of Atoll Islands, Water, 2: 1-27.
- **Denton, G.R.W. and Sian-Denton, C.M (2010)**. Groundwater Monitoring on Guam: Management Responses to Recent Water Quality Violations, Journal of Groundwater Monitoring and Remediation, Spring 2010, pp. 127-133.

- **Bailey, R.T., Jenson, J.W. and Olsen, A.E. (2009).** Numerical Modeling of Atoll Island Hydrogeology. *Groundwater*, 47: 184-196.
- **Denton, G.R.W. and Morrison, R.J. (2009).** Impact of a Rudimentary Landfill on the Trace Metal Status of Pago Bay, Guam. *Marine Pollution Bulletin*, 58: 150-162.
- Denton, G.R.W., Morrison, R.J., Bearden, B.G., Houk, P., Starmer, J.A. and Wood, H.R. (2009). Impact of a Coastal Dump in a Tropical Lagoon on Trace Metal Levels in Surrounding Marine Biota: A Case Study from Saipan, Northern Mariana Islands (CNMI). *Marine Pollution Bulletin*, 58: 424-455.
- **Denton, G.R.W., Siegrist, H.G., and Jano-Edwards, J.P. (2009).** Metal Deficiencies and Imbalances in Wetland Plants from a Manganese-Enriched Wetland in Southern Guam: A Preliminary Investigation. *Progress in Environmental Sciences and Technology,* Vol. II Part B: 1853-1858.
- **Denton, G.R.W., Siegrist, H.G., and Jano-Edwards, J.P.** (2009). Trace Elements in Pandanus (*Pandanus tectorius*) from a Manganese-Enriched Wetland in Southern Guam: A Possible Lytico-Bodig Connection? *Journal of Toxicology and Environmental Health, Part A*, 72: 1-3.
- **Guard, C.P. and Lander, M.A (2009).** Regional Climates, Northwest Pacific, Micronesia. Bulletin of the American Meteorological Society, 90 (7): S168-S170.
- Lander, M.A., Ward, B.D., Diamond, H.J. (2009). Unusually Quiet West Pacific Typhoon Season Ends with a Dolphin Kick. Bulletin of the American Meteorological Society, 90 (7), S95.

Wilson, R., Pyatt, B. and Denton, G.R.W. (2009). An Evaluation of the Bioavailability and Bioaccumulation of Selected Metals Occurring in a Wetland Area on the Volcanic Island of Guam, Western Pacific Ocean. *Journal of Environmental Sciences*, 21: 1-5.

#### 2008

- **Denton, G.R.W., Golabi, M.H., Wood, H.R., Iyekar, C., Concepcion, L.P. and Wen, Y. (2008).** Impact of Ordot Dump on Water Quality of the Lonfit River Basin in Central Guam. 2. Aqueous Chemical and Biological Contaminants. *Micronesica*, 40 (1/2): 149-167.
- Sane, S.M., Desai, C.S., Jenson, J.W., Contractor, D.S., Carlson, A.E. and Clark, P.U. (2008). Disturbed State Constitutive Modeling of Two Pleistocene Tills. *Quaternary Science Reviews*, 10.1016/j.quascirev.2007.10.003, 27: 267-283.
- **Taboroši, D., Jenson, J.W. and Stafford, K.** (2008). Artefatosmilitares E Uso De Cavernas Durante a Segunda Guerra Mundial Nas Ilhas Marianas, Pacifico Oeaste [in Portuguese; English Title: Artifacts and Wartime Use of Caves in the Mariana Islands]. In: L.E.P. Travassos and L.A.V. Figueiredo (Editors), Antopoespeleologia: imaginário, religião eoutras relações humanas com as cavernas. Brazilian Speleological Society, Minas Gerais, Brazil. (in press)

- Carlson, A.E., Jenson, J.W., and Clark P.U. (2007). Modeling the Subglacial Hydrology of the James Lobe of the Laurentide Ice Sheet: *Quaternary Science Reviews*. doi: 10.1016/j.quascirev.2007.02.002.
- **Denton, G.R.W and Sian-Denton, C.M. (2007).** Unsightly Algal Blooms in Tumon Bay, Guam's Premier Tourist Location: Possible Connection to Hotel Landscaping Activities (2007). *Journal Interdisciplinary Environmental Review*, IX (1): 94-106.
- Golabi, M.H., Denton, G.R.W., Wood, H.R., Wen, Y. and Iyekar, C. (2007). Impact of Ordot Dump on Water Quality of the Lonfit River Basin in Central Guam. 1. Soil Characterization of Nutrient Retention. *Micronesica*, 39: 41-45.
- **Lander, M.A.** (2007). Current Conditions and Local U.S. Affiliated Pacific Island Weather and Climate Summaries and Forecasts. *Pacific ENSO Newsletter*. NOAA National Weather Service.
- **Taboroši, D., Jenson, J.W., Stafford, K.W. and Matsuzawa, R. (2007).** World War II Artifacts and Wartime Use of Caves in the Mariana Islands, Western Pacific. *Journal of the Speleological Society of Japan*, 32: 42-53.

Vuki, M., Limtiaco, J., Aube, T., Emmanuel, J., Denton, G.R.W. and Wood, H.R. (2007). Arsenic Speciation Study in Some Spring Waters of Guam, Western Pacific Ocean. 379: 176-179

- **Denton, G.R.W., Concepcion, L.P., Wood, H.R. and Morrison R.J. (2006).** Trace Metals in Marine Organisms from Four Harbours in Guam. *Marine Pollution Bulletin*, 52: 1784-1804
- **Denton, G.R.W., Bearden, B. Concepcion, L.P., Wood, H.R. and Morrison R.J.** (2006). Contaminant Assessment of Surface Sediments from Tanapag Lagoon, Saipan, Commonwealth of the Northern Mariana Islands. *Marine Pollution Bulletin*, 52: 703-710.
- **Denton, G.R.W., Concepcion, L.P., Wood, H.R. and Morrison R.J.** (2006). Polychlorinated Biphenyls (PCBs) in Sediments from Four Harbours in Guam. *Marine Pollution Bulletin*, 52: 711-718.
- Denton, G.R.W., Concepcion, L.P., Wood, H.R. and Morrison R.J. (2006).

  Polycyclic Aromatic Hydrocarbons (PAHs) in Small Island Coastal Environments: A Case Study from Harbours in Guam, Micronesia. *Marine Pollution Bulletin*, 52: 1090-1098.
- **Denton, G.R.W., Concepcion, L.P., Wood, H.R. and Morrison R.J.** (2006). Polychlorinated Biphenyls (PCBs) in Marine Organisms from Four Harbours in Guam. *Marine Pollution Bulletin* 52: 214-238.
- Jenson, J.W., Keel, T.M., Mylroie, J.E., Mylroie, J.R., Stafford, K.W, Taboroši, D. and Wexel, C. (2006). Karst of the Mariana Islands: The Interaction of Tectonics, Glacio-eustasy and Fresh-water/Sea-water Mixing in Island Carbonates: GSA Special Paper 404, Geological Society of America, p. 129-138.
- **Lander, M.A.** (2006). Current Conditions and Local U.S. Affiliated Pacific Island Weather and Climate Summaries and Forecasts. *Pacific ENSO Newsletter*. NOAA National Weather Service.
- Lander, M.A., Velden, C., Harper, B., Wells, F., Beven, J.L. II, Zehr, R. Olander, T. Mayfield, M., Guard, C., Edson, R., Avila, L., Burton, A., Turk, M., Kikuchin, A., Christian, A., Caroff, P. and McCrone P. (2006). The Dvorak Tropical Cyclone Intensity Estimation Technique: A Satellite-Based Method that Has Endured for over 30 Years. *Bulletin of the American Meteorological Society*, 87: 1195-1210.

- **Denton, G.R.W., Concepcion, L.P., Wood, H.R. and Morrison R.J. (2005).** Trace Metals in Sediments of Four Harbours in Guam. *Marine Pollution Bulletin,* 50: 1133-1141.
- Stafford, K.E., Mylroie, J.E., Taborosi, D. and Jenson, J.W. (2005). Eogenetic Karst Development on a Small, Tectonically Active Carbonate Island: Aguijan, CNMI, Mariana Islands, *Transactions of the British Cave Association*, 31: 101-108.
- Stafford, K.W, Mylroie, J.E., Taboroši, D., Jenson, J.W. and Mylroie, J.R. (2005). Karst Development on Tinian, CNMI: Controls on Dissolution in Relation to the Carbonate Island Karst Model. *Journal of Cave and Karst Studies*, 67: 14-27.
- **Taboroši, D., Jenson, J.W. and Mylroie, J.E. (2005).** Karst Features of Guam. *Micronesica*, 38: 17-46.

# 2004

- Carlson, A.E., Jenson, J.W., and Clark P.U. (2004). Field Observations from the Tiskilwa Till, II and Sky Pilot Till, MB of the Laurentide Ice Sheet: *Geographie Physique et Quaternaire*, 58: 229-239.
- **Taboroši, D., Jenson, J.W. and Mylroie, J.E.** (2004). Karren Features in Carbonate Island Karst: Guam, Mariana Islands: *Zeitschrift fur Geomoprhologie*, 48: 369-389.

- Gamble, D. W., Taboroši, D., Mylroie, J.E., Jenson, J.W., Carew, J. L., Jocson, J. M. U., Mylroie, J. R., and Vann, D. T. (2003). The Use of Water Temperature to Characterize Groundwater Discharge of a Coastal Fracture on Guam, U.S.A. *Journal of Coastal Research*, 19: 462-471.
- Keel, T. M., Stafford, K.W., Mylroie, J.E., Jenson, J.W. and Mylroie, J.R. (2003). The Carbonate Island Karst Model as Applied to Rota (Luta), Tinian, and Aguijan Islands, Commonwealth of the Northern Marian Islands. *Journal of Cave and Karst Studies*, 65: 186.
- **Khosrowpanah, S. and Heitz L.F. (2003).** Water Resources Management: A Challenging Issue for Tropical Islands in the Western Pacific. *Journal of Water Resources, American Water Resources Association*, 5: 25-30, May 2003.
- Lander M.A., Duval, P., Beven, J., Clark, D., Lulofs, H., Marra, J., Mojica, R. and Waters K. (2003). Service Assessment: Super Typhoon Pongsona (December 8, 2002). *U.S. Dept. Commerce, NOAA/National Weather Service.* 32 pp. plus appendices.

- Lander, M.A., Guard, C.P. and Chiu, A.N. (2003). Meteorological Assessment: Super Typhoon Pongsona (December 8, 2002). *US Dept of Commerce, NOAA/National Weather Service.* 54 pp.
- Stafford, K.W., Keel, T. M., Mylroie, J.E., Jenson, J.W. and Mylroie, J. R. (2003). Eogenetic Karst Development in the Mariana Islands: Aquijan, Rota, and Tinian: *Journal of Cave and Karst Studies*, 65: 188.
- **Stafford, K.W., Taboroši, D., Keel, T.M., Mylroie, J.E., Mylroie, J.R. and Jenson, J.W. (2003).** 2002-2003 Joint Research Expeditions to the Mariana Islands: Aguijan, Rota, and Tinian: Journal of Cave and Karst Studies, 65: 179-180.
- **Stafford, K.W., Mylroie, J.E., Mylroie, J. R. and Jenson, J.W.** (2003). Tinian, CNMI: A Carbonate Island Karst Model Evaluation (Abstract). *Geological Society of America*, 35: 3.
- **Taboroši, D., Jenson J.W. and Mylroie, J.E. (2003).** Zones of Enhanced Dissolution and Associated Cave Morphology in an Uplifted Carbonate Island Karst Aquifer, Northern Guam, Mariana Islands. *Speleogenesis and Evolution of Karst Aquifers*, <a href="http://www.speleogenesis.info/archive/publication.php?Type=publication&PubID">http://www.speleogenesis.info/archive/publication.php?Type=publication&PubID</a> = 3255, 1: 16.

- Mylroie, J.E. and Jenson, J.W. (2002). Karst Flow Systems in Young Carbonate Islands. *Karst Waters Institute Special Publication 7*. Karst Waters Institute, Charles Town, West Virginia, p. 107-110.
- **Jenson, J.W., Mylroie, J.E., Mylroie, J.R. and Wexel, C. (2002).** Revisiting the Carbonate Island Karst Model (Abstract). *Geological Society of America*, 34: 226.
- **Jocson, J.M.U., Jenson, J.W. and Contractor, D.N. (2002).** Recharge and Aquifer Response: Northern Guam Lens Aquifer, Guam, Mariana Islands, *Journal of Hydrology*, 260: 231-254.
- **Taboroši, D. and Jenson, J.W. (2002).** World War II Artifacts and Wartime use of Caves in Guam, Mariana Islands. *Cave Archaeology and Palaeontology Archive CAPRA 4*, available at http://www.shef.ac.uk/~capra.

# 2001

**Lander, M.A.** (2001). Tropical Cyclones: Meteorological Aspects. *Horticultural Science*, 36: 242-246.

- **Lander, M.A. and Guard, C.P. (2001).** Western North Pacific, North Indian Ocean, and Southern Hemisphere Tropical Cyclones of 1997. *Monthly Weather Review*, 129: 3015-3036.
- Mylroie, J.E. and Jenson, John W. (2001). The Carbonate Island Karst Model Applied to Guam: *Theoretical and Applied Karstology*, 13-14: 51-56.
- Mylroie, J.E., Jenson, J.W., Taboroši, D., Jocson, J.M.U., Vann, D.T. and Wexel, C. (2001). Karst Features of Guam in Terms of a General Model of Carbonate island Karst. *Journal of Cave and Karst Studies*, 63: 9-22.
- Mylroie, J.E., Mylroie, J. R., Jenson, J.W. and Wexel, C. (2001). Cave and Karst Development of Saipan. *Journal of Cave and Karst Studies*, 63: 113.

- Contractor, D.N. and Jenson, J.W. (2000). Simulated Effect of Vadose Infiltration on Water Levels in the Northern Guam Lens Aquifer. *Journal of Hydrology*, 229: 232-254.
- **Heitz, L.F., Khosrowpanah, S. and Nelson J. (2000).** Sizing of Surface Water Runoff Detention Ponds for Water Quality Improvement. *Journal of the American Water Resources Association*, 36: 541-548.
- Mylroie, J.R., Gamble, D.W., Taboroši, D.S., Jenson, J.W., Jocson, J.M.U. and Mylroie, J.E. (2000). Air and Water Cave Temperature Variation in Three Cave Types in Guam, USA: Implications for Aquifer Characteristics. *Journal of Cave and Karst Studies*, 62: 196-197.

# CONFERENCE PROCEEDINGS, PRESENTATIONS AND ABSTRACTS

# 2012

Miklavič, B., Mylroie, J.E., Jenson, J.W., Randall, R.H., Banner, J.L., Partin, J.W. (2012). Evidence of the Sea-level Change Since MIS 5e on Guam, *Tropical West Pacific, NSF Workshop: Sea Level Changes Into MIS 5: From Observations to Predictions*, April 10-14, 2012, Palma de Mallorca, Mallorca, Spain.

- **Denton, G.R.W. and Sian-Denton, C.M. (2011).** A Retrospective Analysis of Water Quality Data for Chemicals of Concern in Guam's Groundwater: Emerging Trends and Future Concerns, Abstract, *Water Resources Sustainability Issues on Tropical Islands*, 14-16 November, Ala Moana Hotel, Honolulu, HI.
- Denton, G.R.W. Trianni, M.S., Bearden, B.G., Houk, P.C. and Starmer J.A (2011). Tracking Down an Unusual Source of Mercury Enrichment in Fish from Saipan Lagoon, Saipan, Commonwealth of the Northern Mariana Islands. *Proceedings* 2011 International Symposium on Environmental Science & Technology, Dongguan, Guangzhou, China, June 1-4, 2011.
- **Denton, G.R.W.** (2011). Mother Nature Sustains Water Quality of Pago Watershed Despite Years of Heavy metal Insult from Ordot Dump. Abstract only. 2<sup>nd</sup> Regional Conference on Island Sustainability, Hyatt Regency, Guam, April 19-20, 2011.
- **Jenson, J.W., Lander, M.A., Randall, R.H.** (2011). Vadose Flow in the Northern Guam Lens Aquifer, *Water Resources Sustainability Issues on Tropical Islands*, Abstract, *Water Resources Sustainability Issues on Tropical Islands*, 14-16 November, Ala Moana Hotel, Honolulu, HI.
- Wen, Y. (2011). Application of Multi-temporal and Multi-source Data for Land Cover Change Detection in Guam, USA, *Proceedings of the 19th International Conference on GeoInformatics*, June 24-26, 2011, Shanghai, China.
- Wen, Y. and Khosrowpanah, S. (2011). Application of LIDAR Data For Delineation of Inarajan Watershed In Guam, USA, Proceedings of 1st International Workshop on Surveying and Geospatial Information Systems (SGIS2011), May 21 22, 2011, Fuxin, Liaoning, China.

- **Bailey, R.T., Jenson, J.W. and Olsen, A.E.** (2010). An Algebraic Model to Predict the Freshwater Lens Thickness of an Atoll Island. In: *Proceedings of the 14th Symposium on the Geology of the Bahamas and Other Carbonate Regions*, Gerace Research Center, 12-16 June, 2008, San Salvador Island, Bahamas (in press).
- **Bailey, R.T., Jenson, J.W. and Olsen, A.E.** (2010). Numerical Modeling of Atoll Island Hydrogeology. In: *Proceedings of the 14th Symposium on the Geology of the Bahamas and Other Carbonate Regions*, Gerace Research Center, 12-16 June, 2008, San Salvador Island, Bahamas (in press).
- Denton, G.R.W. Trianni, M.S., Bearden, B.G., Houk, P.C. and Starmer J.A. (2010), Impact Determination of Unusual Mercury Source on Fisheries Resources in Saipan Lagoon, Saipan, Commonwealth of the Northern Mariana Islands: A Preliminary Assessment. *Proceedings Islands Environments and Resources International Symposium*, University of the Ryukyus, Okinawa, December 18, 2010
- **Hoffman, S.M. and Jenson, J.W. (2010**. Variability of Background Fluorescence in Tropical Karst Aquifers. In: *Proceedings of the 14th Symposium on the Geology of the Bahamas and Other Carbonate Regions*, Gerace Research Center, 12-16 June, 2008, San Salvador Island, Bahamas (in press).
- Hoffman, S.M., Jenson, J.W., Denton, G.R.W., Moran, D.C. and Vacher, L.L. (2010). Background Fluorescence In: Guam's Coastal Waters American Water Resources Association (AWRA). 2010 International Specialty Conference & 8th Caribbean Islands Water Resources Congress on Tropical Hydrology and Sustainable Water Resources in a Changing Climate, August 30 September 1, 2010, San Juan, Puerto Rico.
- Khosrowpanah, S. and Heitz, L. (2010). Predicting Hydropower Potential on Ungaged Streams in Pohnpei Island. Federated States of Micronesia (FSM). *Proceedings of 2010 Annual Water Conference*, Philadelphia, Pennsylvania, November 2010.
- Khosrowpanah, S., Y. Wen, and Taborosi, D. (2010). Development of Digital Atlas of Natural Resources of Southern Guam. *Proceedings of the 9th International Conference on Hydroinformatics*, September 7-10, 2010, Tianjin, China. pp. 1593-1598
- **Khosrowpanah, S. and Heitz, L.F. (2010).** Watershed Management for Pohnpei Island, The Federated States of Micronesia. *Proceedings Islands Environments and Resources International Symposium*, University of the Ryukyus, Okinawa, December 18, 2010

- **Luo, Q.C.** (2010). 2010 Drought in Southwest China and Daoism, *Proceedings of 4th International Workshop on Catchment-scale Hydrological Modeling and Data Assimilation*, Lhasa, China, 21-23 July 2010.
- **Luo, Q.C.** (2010). An ordering scheme for stream networks with channel loops. *Proceedings of 9th International Conference on Hydroinformatics, HIC 2010, Tianjing, China*, Vol.2, Chemical Industrial Press, pp.1697-1704.
- Luo, Q.C. and Khosrowpanah, S. (2010). Developing the LUOM in Southern Guam Watersheds, *Proceedings of 4th International Workshop on Catchment-scale Hydrological Modeling and Data Assimilation, Lhasa, China*, 21-23 July 2010.
- Miklavič, B., Mylroie, J.E., Jenson, J.W., Randall, R.H., Banner, J.L., and Partin, J.W., (2010). Interglacial limestone and its geomorphic features on Guam: implications for relative sea level changend flank margin cave formation, in Gamble, D.W., ed., 15th Symposium of the Geolgy of the Bahamas and Other Carbonate Regions: Gerace Research Center, San Salvador Island, Bahamas.
- **Taboroši, D., Zega, M., Jenson, J.W.** (2010). Assessment of Coastal Erosion and Quantification of Land Loss on Western Pacific Atolls During the Last 50 years, *European Geosciences Union General Assembly*, Vienna, Austria, 2-7 May 2010.
- **Taboroši, D., Jenson, J.W., Sánchez, M., Zega, M. (2010)**. Availability, Usage, and Threats to Freshwater Resources on Low Carbonate Islands in Micronesia, *European Geosciences Union General Assembly*, Vienna, Austria, 2-7 May 2010.
- **Wen, Y. (2010).** Spatio-temporal Analysis of Badland Extent in Southern Guam, Mariana Islands Using Tonal Analysis, *ASPRS 2010 Annual Conference Proceedings*, San Diego, California, USA, April 26 30, 2010.
- Wen, Y. (2010). GIS-based Analysis of Groundwater Quality in Guam, USA, *Proceedings of 18th International Conference on Environmental Indicators & 2010 Annual Meeting of International Society of Environmental Indicators*, September 13 16, 2010, Hefei, China.
- Wen, Y. (2010). Change Detection of Land Cover in Northern Guam. *Proceedings of the 6th International Symposium on Digital Earth*, Beijing, China, September 9 12, 2009.

- **Denton, G.R.W., Siegrist, H.G., and Jano-Edwards, J.P.** (2009). Metal Deficiencies and Imbalances in Wetland Plants from a Manganese-Enriched Wetland in Southern Guam: A Preliminary Investigation. In: Progress in Environmental Sciences and Technology, Vol. II. *Proceedings of the 2007 International Symposium on Environment Science and Technology*, Shanghai, China, June 2-5, 2009.
- **Denton G.R.W. and Sian-Denton, C. (2009).** Management Responses to Groundwater Quality Violations on Guam: 1996-2007. *AWRA Second Summer Specialty Conference on Adaptive Management of Water Resources II*, June 29-July 1, 2009, at Snowbird, Utah.
- **Khosrowpanah, S. (2009)**. The Impact of Guam's Population growth on Island Water Resources. *Proceeding of the International Workshop on Sustainable City Region*, Bali, Indonesia, February 23-24, 2009, p. 137-142.
- **Luo, Q. (2009).** Daoism and Environmental Sustainability A Completely Different Way of Thinking. *Proceedings of International Workshop on Sustainable City Region*, Bali, Indonesia, February 23-24, 2009, p. 164-171.
- **Luo, Q. (2009).** Statistical Implications of Global Warming for Water Yield A Case Study. *Proceedings of the American Water Resources Association 2009 Spring Specialty Conference Managing Water Resources and Development in a Changing Climate*, Anchorage, AK, May 4-6, 2009.
- **Taboroši, D., Jenson, J.W., Jocson, J.M.U., and Mylroie, J.E. (2009).** Coastal Discharge Features from and Uplifted Coastal Island Aquifer: Northern Mariana Islands: *15th International Congress of Speleology*, p. 548-553.
- **Stafford, K., Jenson, J.W., and Mylroie, J.E.** (2009). Eogenetic Karst of the Carbonate Islands of the Northern Marianas: *15th International Congress of Speleology*, p. 542-547.
- **Taboroši, D., Jenson, J. W., Jocson, J. M. U. and Mylroie, J.E.,** 2009. Coastal Discharge Features from an Uplifted Carbonate Island Aquifer: Northern Guam, Mariana Islands. *Proceedings, 15<sup>th</sup> International Congress of Speleology* (Kerrville, Texas, July 19-25)

#### 2008

**Bailey, R.T., Jenson, J.W. and Olsen, A.E.** (2008). Numerical Modeling of Atoll Island Hydrogeology, *14th Symposium on the Geology of the Bahamas and other Carbonate Regions*, Gerace Research Centre, San Salvador, Bahamas.

- **Bailey, R.T., Jenson, J.W. and Olsen, A.E., (2008).** An Algebraic Model to Predict the Freshwater Lens Thickness of an Atoll Island, *14th Symposium on the Geology of the Bahamas and Other Carbonate Regions*, Gerace Research Center, San Salvador Island, Bahamas
- **Denton, G.R.W. and Sian-Denton, C.M. (2008).** Chemical and Biological Integrity of Guam's Groundwater: 1996-2007. *American Water Works Association Annual Conference and Exposition 2008*, Georgia World Congress Center, Atlanta, Georgia. June 8-12, 2008.
- Golabi, M.H. and Denton G.R.W. (2008). The Role of Soil Components Such as Charge Characteristics on the Mobility of Contaminants Leached Down Gradient of the Ordot Landfill Area in Central Guam. 2008 Joint Meeting of The Geological Society of America, Soil Science Society of America, American Society of Agronomy, Crop Science Society of America, Gulf Coast Association of Geological Societies with the Gulf Coast Section of SEPM Houston, Texas. October 5-9, 2008
- Hoffman, S.M., Jenson, J.W., Denton, G.R.W., Moran, D.C. and Vacher, H.L. (2008). Variability of Background Fluorescence in Tropical Karst Aquifers, *14th Symposium on the Geology of the Bahamas and other Carbonate Regions*, Gerace Research Center, San Salvador Island, Bahamas.
- **Khosrowpanah S., and Park, M. (2008).** Identifying the Optimum Land Coverage Practices for Reducing Soil Erosion in Southern Guam's Watershed using a Newly Developed GIS Based Erosion Potential Model. *Annual Meeting of Association of American Geographers*, Boston, Massachusetts, April 15-19, 2008, p. 360
- **Lander M.A.** (2008). A Comparison of Typhoon Best-track Data in the Western North Pacific: Irreconcilable Differences. *Proceedings of the American Meteorological Society* 28<sup>th</sup> Conference on Hurricanes and Tropical Meteorology, Orlando FL, May 2008.

  (http://ams.confex.com/ams/28Hurricanes/techprogram/paper\_137395.htm)
- Mylroie, J.E., Mylroie, J.R. and Jenson, J.W. (2008). Caves and Non-Caves of Fais Island, Federated States of Micronesia, *National Speleological Society Convention*, pp. 114. (Abstract)
- Sinclair, D.J., Banner, J.L., Taylor, F.W., Quinn, T.M., Jenson, J.W. and Mylroie, J.E. (2008). Deglacial Climate Dynamics in the Western Pacific Ocean Measured in a Stalagmite from Guam, *Goldschmidt Conference*, Vancouver, B.C.

- Wen, Y. (2008). Spatio-Temporal Analysis of Land Cover Change in the Coastal Zone of Southern Guam (Abstract). *Proceedings of the Ninth Biennial Pan Ocean Remote Sensing Conference-PORSEC 2008 'Oceanic Manifestation of Global Changes'* December 2–6, 2008, Guangzhou, China.
- Wen Y., and Khosrowpanah, S. (2008). Land Cover Classification Accuracy Assessment in Guam. Presented at 2008 Annual Meeting, *Annual Meeting of Association of American Geographers*, Boston, Massachusetts, April 15-19, 2008, p. 738.

- **Denton, G.R.W., Olsen, M.C. and Wen, Y. (2007).** Solid Waste Disposal in Guam: The Impact of an Unsanitary Landfill on the Metal Status of Adjacent Aquatic Community Representatives. *Proceedings of the 2007 International Symposium on Environment Science and Technology*, Beijing, China, November 13-16, 2007, p. 1169-1176.
- **Denton, G.R.W., Olsen, M.C. and Wen, Y. (2007)** Solid Waste Disposal in Guam: The Impact of an Unsanitary Landfill on the Metal Status of Adjacent Aquatic Community Representatives. 13<sup>th</sup> International Interdisciplinary Conference on the Environment, June 30-July 3, 2007, Portland, Maine.
- Olsen, A.E., Habana, N., Heitz, L.F. and Jenson, J.W. (2007). A Transfer Function Model for Deep Karst Vadose Zones, *The ASA-CSSA-SSSA International Annual Meetings*, New Orleans, Louisiana.
- **Sian-Denton and Denton, G.R.W.** (2007). Microbiological Contaminants in Guam's Groundwater Past and Present: Benefits of Sound Management Practices. 13<sup>th</sup> International Interdisciplinary Conference on the Environment, June 30-July 3, 2007, Portland, Maine.

- **Denton, G.R.W. and Sian-Denton, C.M. (2006).** Unsightly Algal Blooms in Tumon Bay, Guam's Premier Tourist Location: Possible Connection to Hotel Landscaping Activities. *Proceedings 12<sup>th</sup> International Interdisciplinary Conference on the Environment.* Kona, Hawaii, June 22-24, 2006.
- Desai, C.S., Sane, S., Jenson, J.W., Contractor, D.S., Carlson, A.E. and Clark, P.U., (2006). A Unified Constitutive Model for Subglacial Till, Part Ii: Laboratory Tests, Disturbed State Modeling, and Validation for Two Subglacial Tills, *American Geophysical Union, Fall Meeting*, San Francisco, p. C31A-1223.

- Jenson, J.W., Desai, C.S., Clark, P.U., Contractor, D.S., Sane, S. and Carlson, A.E., (2006). A Unified Constitutive Model for Subglacial Till, Part I: The Disturbed State Concept, *American Geophysical Union, Fall Meeting*. AGU, San Francisco, p. C31A-1222.
- **Khosrowpanah, S. and Heitz, L.F. (2006).** Sources to Tap: Virtual Management of a Water Delivery System. *Proceeding of 2006<sup>th</sup> UCOWR/NIWR Annual Conference*, Santa Fe, New Mexico, July 18-20, 2006.
- **Lander, M.A. and Guard C. (2006).** The Urgent Need for a Re-analysis of Western North Pacific Tropical Cyclones. *Proceedings 27<sup>th</sup> AMS Annual Conference on Hurricanes and Tropical Meteorology*, Monterey, CA, April 2006.
- Mylroie, J.E., Mylroie, J.R., Jenson, J.W. and MacCracken, R.S. (2006). Fresh-Water Lens Anisotropy and Flank Margin Cave Development, Fais Island, Federated States of Micronesia, *Proceedings 13<sup>th</sup> Symposium on the Geology of the Bahamas and other Carbonate Regions*, Gerace Research Center, San Salvador Island, Bahamas. (in press)
- **Reece, M.A., Mylroie, J.E., and Jenson, J.W. (2006).** Notches in Carbonate Cliffs and Hillslopes: Origin and Implications. *Proceedings of the 12th Symposium on the Geology of the Bahamas and Other Carbonate Regions*, Gerace Research Center, San Salvador, Bahamas, p. 143-152.
- **Sian Denton, C.M. and Denton G.R.W. (2006).** Impact of Economic Growth and Urban Development on the Chemical Integrity of Guam's Groundwater Resources. *Proceedings 12<sup>th</sup> International Interdisciplinary Conference on the Environment.* Kona, Hawaii, June 22-24, 2006.
- **Taborosi, D., Jenson, J.W. and Mylroie, J.E. (2006).** Karst Environments of Guam, Mariana Islands. *Proceedings of the 12<sup>th</sup> Symposium on the Geology of the Bahamas and Other Carbonate Regions*, Gerace Research Center, San Salvador, Bahamas, p. 220-227.

- **Khosrowpanah, S., Lander, M.A. and Heitz, L.F. (2005).** Pohnpei-the Wettest Island on Earth? Tools for Managing Watersheds. *Proceedings of the Institutions for Sustainable Watershed Management, American Water Resources Association,* Honolulu, Hawaii, June 27-29, 2005.
- **Khosrowpanah, S., Lander, M.A. and Heitz, L.F. (2005).** Pohnpei-the Wettest Island on Earth? Tools for Managing Watersheds. *Proceedings of the Institutions for Sustainable Watershed Management, American Water Resources Association*, Honolulu, Hawaii, June 27-29, 2005.

- Keel, T.M., Jenson, J.W., Mylroie, J.E., Mylroie, J.R., Stafford, K.W. and Camacho, R. (2004). The Caves of Rota, Commonwealth of the Northern Mariana Islands. *Proceedings of the 12<sup>th</sup> Symposium on the Geology of the Bahamas and Other Carbonate Regions*, Gerace Research Center, San Salvador, Bahamas, p. 76-87.
- Mylroie, J.E., Jenson, J.W., Mylroie, J.R. and Carew, J.L. (2004). Epikarst on Eogenetic Rocks. *Proceedings of the Epikarst Conference, Karst Waters Institute Special Publication*, 9: 132-134
- Mylroie, J.E., Mylroie, J.R. and Jenson, J.W. (2004). Modeling Carbonate Island Karst. *Proceedings 11<sup>th</sup> Symposium on the Geology of the Bahamas and other Carbonate Regions*, Gerace Research Center, San Salvador Island, Bahamas, p.135-144
- **Reece, M.A., Mylroie, J.E. and Jenson, J.W. (2004).** Notches in Carbonate Cliffs and Hillslopes: Origin and Implications. 12<sup>th</sup> Symposium on the Geology of the Bahamas and Other Carbonate Regions, p. 25-26.
- Stafford, K.W, Mylroie, J.E., Mylroie, J.R., Jenson, J.W. and Taboroši, D. (2004). Coves and Pocket Beaches: Littoral Erosion of Flank Margin Caves. *Geological Society of America Abstracts and Programs*, 36(5): 284
- Stafford, K. W., Mylroie, J.E., Jenson, J.W., Mylroie, J.R., and Taboroši, D. (2004). Dissolution Controls Related to the Carbonate Island Karst Model on Tectonically Active, Carbonate Islands: Tinian and Aguijan, CNMI. *Proceedings of the 12<sup>th</sup> Symposium on the Geology of the Bahamas and Other Carbonate Regions*, p. 205-219.
- Stafford, K.W., Mylroie, J.,E., Jenson, J.W., Mylroie, J.R. and Taboroši, D. (2004). Dissolution Controls Related to the Carbonate Island Karst Model on Tectonically Active, Carbonate Islands: Tinian and Aguijan, CNMI. *Proceedings* 12<sup>th</sup> Symposium on the Geology of the Bahamas and Other Carbonate Regions, p. 30-31.
- Stafford, K.W., Taboroši, D., Keel, M., Mylroie, J.M., Mylroie, J.R. and Jenson, J.W. (2004). Joint Research Expeditions to Mariana Islands: Aguijan, Rota, and Tinian. *Proceedings of the National Speleological Society National Convention*.
- Stafford, K.W., Mylroie, J.E., Jenson, J.W., Mylroie, J.R. and Taboroši, D. (2004). Dissolution Controls Related to the Carbonaet Isladn Karst Model on Tectonically Active, Carbonate Islands: Tinian and Aguijan, CNMI. *Proceedings of the 12<sup>th</sup> Symposium on the Geology of the Bahamas and Other Carbonate Regions*, p. 205-219.

- **Taboroši, D., Jenson, J.W. and Mylroie, J.E. (2004).** Karst Features of Guam, Mariana Islands. *Proceedings12<sup>th</sup> Symposium on the Geology of the Bahamas and Other Carbonate Region*, p. 31.
- **Taboroši, D., Jenson, J.W. and Mylroie, J.E. (2004).** Karst Environments of Guam, Mariana Islands. *Proceedings of the 12<sup>th</sup> Symposium on the Geology of the Bahamas and Other Carbonate Regions*, p. 220-227.
- Wen, Y. and Wang, Y. (2004). Validation of Spatial Diffusion Model for Simulation of Suburban Sprawl, *ASPRS Annual Conference Proceedings*, Denver, CO, May 23–28, 2004.
- Wen, Y. and Wang, Y. (2004). Cell-based Dynamic Modeling of Urban Land Cover Change. *Proceedings 100<sup>th</sup> Annual Meeting of the Association of American Geographers (AAG)*, Philadelphia, Pennsylvania, March 14-19, 2004.

- **Heitz L.F. and Rumong, L. (2003)**. Water Water Everywhere but I Can't Take a Shower: Using Rainwater Catchment Systems for Emergency Backup Water Supplies. *Proceeding of the 11<sup>th</sup> International Rainwater Catchment Systems Conference*, Mexico City, Mexico, September 2003.
- **Iyekar, C., Golabi, M. Denton, G.R.W. and Wood, H.R. (2003).** Impact of Ordot Dump on Water Quality of Lonfit River Basin in Central Guam. *Proceedings* 20<sup>th</sup> *Pacific Science Congress*, Bangkok, Thailand, March 17-21, 2003.
- **Khosrowpanah, S. and Scheman, N. (2003).** Badland Erosion rates and Sources in a Tropical Watershed. *Proceedings of 2003<sup>rd</sup> Annual Conference, Soil and Water Conservation Society, Spokane, Washington, July 2003.*
- McDonald, M.Q. and Jenson, J.W. (2003). Historical Analysis of Chloride ion Concentrations in Production Wells in the Northern Guam Lens Aquifer, Guam, Mariana Islands. *Proceedings 2<sup>nd</sup> International Conference on Saltwater Intrusion and Coastal Aquifers: Monitoring, Modeling and Management*, March 30-April 2, 2003, Merida, Yucatan, Mexico.
- Mylroie, J.E., Jenson, J.W., Mylroie, J.R. and Carew, J.L. (2003). Epikarst on Eogenetic Rocks. *Proceedings of the Epikarst Conference, Karst Waters Institute*, p. 17.
- **Stafford, K.W., Mylroie, J.E., Mylroie, J.R. and Jenson, J.W. (2003).** Tinian, CNMI: A Carbonate Island Karst Model Evaluation (Abstract). *Geological Society of America Abstracts and Programs*, 35(1): 3.

- Stafford, K.W., Mylroie, J.E., Taboroši, D., Mylroie, J.R., Keel, T.M. and Jenson, J.W. (2003). Structurally Controlled Eogenetic Karst: Mariana Islands. *Proceedings GSA Annual Meeting*, Seattle, WA, 34: 452.
- Wen, Y. and Wang, Y. (2003). Coupling Spatial Diffusion and Fractals for Simulation of Suburban Sprawl. *Proceedings GeoInformatics* 2003 International Conference, Toronto, Canada.
- Wen, Y. and Wang, Y. (2003). Spatial Diffusion Modeling for Simulation of Suburban Sprawl. *ASPRS 2003 Annual Conference Proceedings*, Anchorage, Alaska, May 5-9, 2003.

- **Jenson, J.W., Mylroie, J.E., Mylroie, J.R. and Wexel, C. (2002).** Revisiting the Carbonate Island Karst Model. *Geological Society of America, Abstracts with Programs*, 34(6): 226.
- **Lander, M.A. and Edson, R.T. (2002).** Evaluation of Microwave Imagery in the Life Cycle of Tropical Cyclones. *Proceedings of the 25th AMS Conference on Hurricanes and Tropical Meteorology*, May 2002, San Diego, California, p. 477-478
- **Khosrowpanah, S. (2002).** Rainfall Erosivity Factors for Selected Islands in the Federated States of Micronesia. *Proceedings American Water Resources Association*, New Orleans, Louisiana, May 2002, p. 225-230.
- Lander, M.A. Edson, R.T., Cantrell, C.E., Franklin, J.L., Chang, P.S. and Hawkins, J.D. (2002). Operational Use of Quickscat Over Tropical Cyclones. *Proceedings of the 25th AMS Conference on Hurricanes and Tropical Meteorology*, May 2002, San Diego, California, p. 41-42.
- **Lander, M.A.** (2002). A Look at Global Tropical Cyclone Activity with Respect to the Atlantic Change-Point Year of 1995. *Proceedings of the 25th AMS Conference on Hurricanes and Tropical Meteorology*, May 2002, San Diego, California, p. 142-143.
- **Lander, M.A. and Ward, B.D., Jr. (2002).** Distal and Sympathetic Surface Trough Development Induced by TUTT Cells: A Case Study. *Proceedings of the 25th AMS Conference on Hurricanes and Tropical Meteorology*, May 2002, San Diego, California, p 446-447.
- Mylroie, J.E. and Jenson, J.W. (2002). Karst Flow Systems in Young Carbonate Islands. In: J.B. Martin, C.M. Wicks and I.D. Sasowsky (Editors), *Karst Frontiers: Florida and Related Environments. Karst Waters Institute Special Publication* 7. Karst Waters Institute, Charles Town, West Virginia, p. 107-110.

- **Mylroie, J.E., Mylroie, J.R. and Jenson, J.W. (2002).** Modeling Carbonate Island Karst. In: R. Martin and B. Panuska (Editors), 11<sup>th</sup> ssymposium on the Geology of the Bahamas and Other Carbonate Regions, Gerace Research Center, San Salvador Island, Bahamas, p. 135-144.
- **Taboroši, D. and Jenson, J.W. (2002).** Fluviokarst on a Small Carbonate Island: Guam, Mariana Islands. *Geological Society of America Abstracts with Programs*, 34(6).
- Wen, Y. and Wang, Y. (2002). Spatial Diffusion Modeling: A New Approach in Simulation of Urban Sprawl. *ACSM- ASPRS 2002 Annual Conference Proceedings*, Washington DC, April 19-22, 2002.

- Concepcion, L.P. and Denton, G.R.W. (2001). PCBs in Agana Swamp, Guam: Historic Overview and Current Research. *Proceedings of the 10<sup>th</sup> Pacific Science Inter-Congress*, Guam, June 1-6, 2001.
- **Denton, G.R.W. (2001).** Nutrient Sources and Pathways into Tumon Bay. *Proceedings* 20<sup>th</sup> Annual Pacific Islands EPA Conference, Hyatt Hotel, Guam. June 11-15, 2001.
- **Denton, G.R.W. and Heitz L.F. (2001).** Potential Impact of Landscaping Activities on the Nutrient Status of Tumon Bay, Guam. *Proceedings of the 10<sup>th</sup> Pacific Science Inter-Congress*, Guam, June 1-6, 2001
- **Denton, G.R.W. and Siegrist H.G. (2001).** Metal Deficiencies and Imbalances in Wetland Plants from Guam. *Proceedings of the 10<sup>th</sup> Pacific Science Inter-Congress*, Guam, June 1-6, 2001
- Gamble, D.W., Mylroie, J.E., Jenson, J.W., Carew, J.L., Taboroši, D., Jocson, J.M.U., Vann, D.T. and Mylroie, J.R. (2001). Freshwater resources on Guam: Calculating Halocline position and fresh water discharge via temperature profile. *Proceedings of the 10th Pacific Science Inter-Congress*, Guam, June 1-6, 2001, p.104
- **Heitz, L.F. and Denton G.R.W. (2001).** A Fully Automated Sequential Sampling Device for Monitoring Contaminants in Urban Runoff. *Proceedings of the 10<sup>th</sup> Pacific Science Inter-Congress*, Guam, June 1-6, 2001
- **Heitz L.F. (2001).** Rainwater Catchment System Design: A Delicate Balancing Act with Examples from Iloilo City, Philippines. *Proceedings 2<sup>nd</sup> East Asia Conference on Rainwater Utilization*. Sponsored by Philippine Watershed Management Coalition and Central Philippine University, Iloilo, Philippines, November 7-9, 2001

- **Heitz, L.F. (2001).** Rainwater Catchment System Design In The Western Pacific, Proceedings of the 10th Pacific Science Inter-Congress, Guam, June 1-6, 2001.
- **Lander, M.A.** (2001). Global Tropical Cyclone Activity During the 1990's: Pronounced Effects of ENSO and Inter-decadal Changes. *Proceedings of the 10<sup>th</sup> Pacific Science Inter-Congress.* June 2001. Tumon, Guam.
- **Lander, M.A.** (2001). Responses of Well Levels on Northern Guam to Short-term and Long-term Variations of Rainfall and Tide. *Proceedings of the 10<sup>th</sup> Pacific Science Inter-Congress*, June 2001. Tumon, Guam.
- **Mylroie, J.E. and Jenson, J.W. (2001).** The Carbonate Island Karst Model. *Proceedings of the 10<sup>th</sup> Pacific Science Inter-Congress,* Guam, June 1-6, 2001, p. 101
- **Nadeau, T. and Denton G.R.W. (2001).** Nutrient Studies in the Togcha River, Guam: Phosphorus and Total Organic Carbon. *Proceedings of the 10<sup>th</sup> Pacific Science Inter-Congress*, Guam, June 1-6, 2001
- **Okura, S., Denton, G.R.W. and Smith B. (2001).** Imposex in Gastropod Molluscs from Apra Harbor, Guam. *Proceedings of the 10<sup>th</sup> Pacific Science Inter-Congress*, Guam, June 1-6, 2001.
- Wexel, C., Jenson, J.W., Mylroie, J.R. and Mylroie, J.E. (2001). Carbonate Island Karst of Saipan. *Proceedings Geological Society of America*, 33: A-6.
- **Soto, A.D., Denton, G.R.W. and Wood H.R. (2001).** Mobility and Persistence of Carbaryl in a Guam Soil. *Proceedings of the 10<sup>th</sup> Pacific Science Inter-Congress*, Guam, June 1-6, 2001.

- Gamble, D.W., Mylroie, J.R., Mylroie, J.E., Taboroši, D.S. and Jenson, J.W. (2000). Field Assessment of Coastal Fracture Discharge on the Northwest Coast of Guam Using Temperature Sensors. *Proceedings Limestone Island Aquifers Conference*, June 8, 2000, University of Guam.
- **Heitz L.F. (2000).** Rainwater Utilization and Development in the Caroline and Marianas Islands of the Western Pacific, East Asia (2000). *ProceedingsRainwater Utilization Workshop*, National Taiwan University, Taipei, Taiwan, Oct. 31–Nov. 3, 2000.
- **Lander, M.A.** (2000). The Tropical Cyclone Distribution in the western North Pacific during the El Niño-La Niña swing of 1997-99: Extraordinary Interannual Changes. *Proceedings of the 24th AMS Conference on Hurricanes and Tropical Meteorology*, June 2000, Fort Lauderdale, Florida

- Mylroie, J.R. and Jenson, J.W. (2000). Guam and the Carbonate Island Karst Model. Proceedings of the Joint Meeting of the Friends of Karst, Theoretical and Applied Karstology, and IGCP 448. Cluj-Napoca, Romania, p. 82-86.
- Mylroie, J.R. and Jenson, J.W. (2000). The Carbonate Island Karst Model. In: J.A. Ballwebber (Editor), *Mississippi Water Resources Conference*, Raymond, MS, p. 371-375.
- Mylroie, J.E. and Jenson, J.W. (2000). The Carbonate Island Karst Model. *Proceedings Mississippi Water Resources Conference.*, p. 57.
- Mylroie, J.E. and Jenson, J.W. (2000). The Carbonate Island Karst Model. *Proceedings Limestone Island Aquifers Conference*, June 8, 2000, University of Guam.
- Mylroie, J.E. and Jenson, J.W. (2000). The Carbonate Island Karst Model. *National Speleological Society Annual Meeting*, p. A-15.
- Mylroie, J.E. and Jenson, J.W. (2000). CIKM, the Carbonate Island Karst Model. *Geological Society of America* Vol 32, p. A-355.
- Mylroie, J.R., Gamble, D.W., Taboroši, D.S., Jenson, J.W., Jocson, J.M.U. and Mylroie, J.E. (2000). Air and Water Cave Temperature Variation in Three Cave Types in Guam, USA: Implications for Aquifer Characteristics. *National Speleological Society Annual Meeting*. p. A-15 A-16.
- **Reece, M.A., Mylroie, J.E. and Jenson, J.W. (2000).** Cave and Karst Development on Guam: Implications for Aquifer History. *National Speleological Society Annual Meeting.* p. A-15.
- **Reece. M.A., Mylroie, J.E. and Jenson, J.W. (2000).** Notches in Carbonates: Paleohydrological Implications. *Proceedings 10<sup>th</sup> Symposium on the Geology of the Bahamas and Other Carbonate Regions*, Bahamian Field Station, San Salvador Island, Bahamas, p. 21.